2023 Michigan Fishing Guide

Rules apply from April 1, 2023 - March 31, 2024





Get the digital guide at Michigan.gov/DNRDigests

2023 MICHIGAN FISHING GUIDE

- CONTENTS -

Amphibians & Reptiles	
Angler Harassment Information	33
Angler Rights On Public Streams	
Aquatic Invasive Plants & Animals	.68-69
Boat Registration Information	70
Bow & Spear Fishing Regulations	16-17
Common Fish Species	36-39
Customer Service Centers	73
Definitions & Terms	
Description of Inland Waters	7
Eat Safe Fish	
Exceptions to General Regulations	
by County	28-31
Fishing Seasons Chart	4
Fishing Tournament Information	70
General Fishing Regulations	
General Netting Regulations	
GL Commercial Fishing & Research Nets	19
GL Trout & Salmon	18-21
Ice Shanties	70
Inland Trout & Salmon Regulations	42-65
County Listing of Lakes and Streams	.48-65
Gear Restricted Streams	.44-46
Inland Trout & Salmon Lake Regulations	42
Inland Trout & Salmon Stream Regulatior	
Lake Sturgeon Regulations	15
Lawful Fishing Methods	10
License Information	
& Requirements	
Major Regulation Changes	3
Marked & Tagged Fish	
Master Angler & State Record Information	
Michigan-Indiana Bordering Lakes	
Michigan-Wisconsin Boundary Waters	
Native American Fishing	
Parasites & Diseases of Fish	71
Personal Flotation Devices	33
Railroad Rights-Of-Way	33
Seasonal Fish Mortalities	71
Special Northern Pike &	
Muskellunge Regulations	
Sylvania Wilderness Area	
Unlawful Activities	
Viral Hemorrhagic Septicemia Virus Statewide Regulations	27
-	

The Michigan Department of Natural Resources is committed to the conservation, protection, management, use and enjoyment of the state's natural and cultural resources for current and future generations.

The Michigan Natural Resources Commission (NRC) is a seven-member public body whose members are appointed by the Governor and subject to the advice and consent of the Senate. The NRC oversees the management of fish and wildlife in the State of Michigan. The commission conducts monthly, public meetings in locations throughout Michigan. Citizens are encouraged to become actively involved in these public forums. For more information visit **Michigan.gov/NRC**.

Have a photo you think would look great on the cover of the next Michigan Fishing Guide?

We're seeking photos that focus on places to fish, instead of people or fish species. Photos should be portrait orientation. If you've got one, email it to **DNR-Fisheries@Michigan.gov**.

A complete listing of regulations and legal descriptions are available at: *Michigan.gov/DNR*

The State of Michigan allows appropriate advertising in its annual regulations to reduce costs of printing. Many states have adopted a similar strategy. Promotional advertising does not constitute endorsement by the Michigan Department of Natural Resources.

The Michigan Department of Natural Resources provides equal opportunities for employment and access to Michigan's natural resources. Both state and federal laws prohibit discrimination on the basis of race, color, national origin, religion, disability, age, sex, height, weight or marital status under the Civil Rights Acts of 1964 as amended (MI PA 453 and MI PA 220, Title V of the Rehabilitation Act of 1973 as amended, and the Americans with Disabilities Act). If you believe that you have been discriminated against in any program, activity, or facility, or if you desire additional information, please write: Human Resources, Michigan Department of Natural Resources, P.O. Box 30028, Lansing, MI 48909-7528 or the Michigan Department of Civil Rights, Cadillac Place, Suite 3-600, 3054 W. Grand Blvd., Detroit, MI 48202 or the Division of Federal Assistance, U.S. Fish and Wildlife Service, 4401 North Fairfax Drive, Mail Stop MBSP4020, Arlington, VA 22203.

This publication is available in alternative formats upon request.

How to use this guide:

- 1. Decide what species you're fishing for, on what waterbody (Great Lakes, inland lakes, rivers/streams), and in what county.
- 2. For fish other than trout, check out the "General Fishing Regulations" on page 12.
- 3. Inland trout & salmon regulations can be found starting on page 42. It's also helpful to check the online maps (Michigan.gov/Fishing).
- 4. Make sure to check the "Exceptions to General Fishing Regulations by County" content for special regulations (starting on page 28).
- 5. Make sure to read over the "Lawful Fishing Methods", "Unlawful Activities" and "Definitions & Terms" sections.
- 6. Finally, be sure to check the Table of Contents for other opportunities and important information.

And don't forget to buy a fishing license at Michigan.gov/DNRLicenses

Michigan's Fight Against Aquatic Invasive Species

The DNR is taking action to prevent the introduction and spread of aquatic invasive species in our rivers, lakes, and streams to keep them world-class. We can't do it alone – see below for ways to get involved.

- 1. The Michigan Invasive Species Grant Program provides \$3.6 million annually for projects that prevent, monitor, respond to and control invasive species. Visit **Michigan.gov/MISGP.**
- 2. Attention anglers and boaters! You can help prevent the spread of invasive species by cleaning your gear and properly disposing of bait. Visit **Michigan.gov/Invasives** to learn more about what you can do.
- 3. If you see something strange report it! Take a photo of the species in question and contact the DNR through **Michigan.gov/Invasives.**







Silver Carp

Red Swamp Crayfish

New Zealand Mud Snail

Learn more about aquatic invasive species on pages 68-69.

License Items & Fees

Purchase your fishing license (and more) online at *Michigan.gov/DNRLicenses.*

All fishing licenses are good for all species allowed for harvest as indicated in this Fishing Guide. **A \$1 surcharge is included in the resident annual, nonresident annual, and senior annual fishing licenses as well as the combo hunt and fish licenses, as noted with the asterisk (*).** Revenue generated from these funds will be used to educate the public on the benefits of hunting, fishing and trapping in Michigan, and the impact of these activities on the conservation, preservation and management of the state's natural resources in accordance with statute. **Learn more at Michigan.gov/DNR.**

Item Type	Fee
DNR Sportcard	\$1
All Species Fishing Licenses	
Resident Annual	\$26*
Nonresident Annual	\$76*
Senior Annual (Residents 65 or older or Residents who are legally blind – see p. 6)	\$11*
Daily Fish (Resident or Nonresident) This license is valid for 24 hours and may be purchased as needed	\$10/day
Underwater Spearfishing (Resident or Nonresident) Required for the activity as described on p. 16. Reporting is required.	Free (A DNR Sportcard may be needed. See p. 6.)
Voluntary Youth (Age 16 and under)	\$2*
Combo Hunt/Fish Licenses (Base, Annual Fishing, 2 Deer)	
Hunt/Fish Resident	\$76*
Hunt/Fish Senior Resident	\$43*
Hunt/Fish Nonresident	\$266*

Fishing license fees are waived for Michigan residents who are veterans with 100% disability or active-duty military (see p. 6).

Who needs a Michigan fishing license?

A license is required when targeting fish, amphibians, crustaceans and reptiles in public waters of the state. If you are 17 years of age or older and fish in Michigan, you must purchase a fishing license. If you are under 17, you may fish without a license, but you are required to observe all fishing rules and regulations. If turning 17 at any point during the current season (April 1 - March 31) you'll need to buy a license.

Note: The youth fishing license is voluntary and not required for ages 16 and under (See p. 9).

Where can you purchase a Michigan fishing license (or replace a lost one)?

Option 1: Online at Michigan.gov/DNRLicenses

Option 2: On the Michigan DNR Hunt Fish App

Option 3: At a License Agent (find the list at Michigan.gov/DNRLicenseAgents)

Option 4: At a DNR Customer Service Center (find the one closest to you on p. 73)

Need help? Problems buying your license online? Call the DNR's eLicense Help Desk: 517-284-6057

Where does the fishing license revenue go?

For information concerning where fishing license funds are used please see p. 72.

Any adult actively assisting a minor must have a fishing license. However, adults without a fishing license may do the following:

- · Help land a fish with a net or their hands
- Help unhook a fish
- Set up the fishing rod with the appropriate gear
- Bait the hook
- Fix tangles or snags

• Cast the line for young anglers; however, it should be stressed the young angler must be an active participant while the adult is only assisting

New regulations appear in red text throughout the guide.

Note: Always call 888-367-7060 or check online at Michigan.gov/Fishing for the most recent regulation information.

Lower Saginaw River Walleye Season Change

Effective January 1, 2023 the possession season for walleye shall be open all year on the following waters: Lake Huron waters of MH-4 (see p. 20) including Saginaw Bay and lower Saginaw River (Bay and Saginaw counties) from the mouth of the river, upstream to the West Center Street (Douglas G. Schenk) Bridge: The daily possession limit for walleye is 8 with a 13" minimum size limit.

Artificial Flies Definition

The artificial flies definition has been updated to the following: Known as wet and dry flies, streamers, or nymphs, is defined as a singlepointed hook, or not more than two singlepointed hooks connected in-line (the second hook commonly known as a stinger hook), crafted with natural, artificial and/or synthetic materials attached to the hook with thread. An artificial fly may not include a spinner, spoon, scoop, lip or any other fishing lure or bait attached. Material of any type cannot be attached above the eye of the hook. The fly or leader may be weighted, but no weight shall be attached to the terminal tackle in a manner that allows the weight to be suspended from or below the hook. Single-pointed hooks are restricted to measuring 1/2-inch or less from point to shank.

Master Angler Program Updates

The master angler minimum entry lengths have been adjusted as indicated on p. 35 for several fish species.



REPORT ALL POACHING (CALL OR TEXT): 800-292-7800

NOTICE: This brochure is not a legal notice or a complete collection of fishing regulations and laws. It is a condensed guide issued for anglers' convenience. Copies of Michigan's regulations can be obtained from *Michigan.gov/DNR*.





		2023 Fishing Seasons	Seasons							
This table provides general hook-and-line fishing seasons/dates for the species listed. There are many other fishing regulations associated with these species and seasons. Please refer to the rest of the 2023 Michigan Fishing Guide for regulations concerning size limits, possession limits, and other restrictions.	is/dates for 1 gan Fishing	the species listed. The	re are many oth s concerning siz	er fishing e limits, p	regulation ossession	ns associa limits, ar	ated with	these sports the structure of the second sec	ecies and seasons. าs.	
Species			Season Dates	Dates					More Info.	
	April M	May June July	Aug. Sep.	Oct. N	Nov. Dec.	. Jan.	Feb.	March		
Largemouth & Smallmouth Bass										_
Catch-and-immediate-release on all waters (except as noted below)			Open for Entire Year	tire Year					Page 12	
Possession season on all waters, including Great Lakes (except as noted below)		May	May 27 - December 31	31					Pages 12-13	
Possession season on Lake St. Clair & St. Clair & Detroit rivers		nſ	June 17 - December	ber 31					Page 12	
Muskellunge		-								
Catch-and-immediate-release on all waters			Open for Entire Year	tire Year					Pages 12-14	
Possession season on all Great Lakes & inland waters & St. Marys River- (except as noted below)			Jur	June 3- March 15	ch 15				Pages 12-14	
Possession season on Lake St. Clair & St. Clair & Detroit rivers			June 3 - December 31	er 31					Pages 12-14	
Northern Pike & Walleye										
Possession season on Lower Peninsula Great Lakes, Lake St. Clair & St. Clair & Detroit rivers			Open for Entire Year	tire Year					Pages 12-14	
Possession season on Lower Peninsula inland waters			April 29 - March 15	larch 15					Pages 12-14	
Possession season on Upper Peninsula Great Lakes, inland waters & St. Marys River			May 15	May 15 - March 15	15				Pages 12-14	
Salmon & Trout										
Great Lakes, Lake St. Clair, St. Mar ys River, St. Clair & Detroit rivers	Open fo	Open for Entire Year (See Great Lakes Lake Trout & Splake information below as well)	eat Lakes Lake T	rout & Sp	lake infori	nation b	elow as v	vell)	Pages 18-21	
(Inland) Type 3 & 4 streams and Type B, C, E & F lakes			Open for Entire Year	tire Year					Pages 42-65	
Possession & fishing season (inland) Type 1 & 2 streams		April 29 - September 30	30						Pages 42-65	
Possession & fishing season (inland) Type A & D lakes		April 29- October 31	er 31						Pages 42-65	
Gear Restricted streams		Please see Page	Please see Pages 44-46 for information concerning seasons on these streams.	ormation	concernin	g season	s on the	se stream	S.	
Channel Catfish, Flathead Catfish, Cisco, Lake Whitefish, Round Whitefish, Smelt, Sunfishes, White Bass, Yellow Perch & Other Species	efish, Roun	d Whitefish, Smelt,	Sunfishes, Wh	ite Bass,	Yellow Pe	rch & OI	ther Spe	cies		
All waters open for fishing			Open for Entire Year	tire Year					Pages 12-14	_
	4 on Pages	: 20-21								
Lake Sturgeon - See lable 2 on Page 15										_

FISHING SEASONS



JA4SSPORTINGGOODS.COM

Fishing License Requirements and Special Provisions:

- You must purchase a license if you are 17 years of age or older.
- If you are under 17, you may fish without a license, but you are required to observe all fishing rules and regulations.
- When fishing, you must carry your license and the identification used to purchase that license and exhibit both upon request of a Michigan Conservation Officer, a Tribal Conservation Officer or any law enforcement officer.
- The Michigan Department of Natural Resources has an electronic license that allows an individual to display a copy of the fishing license using a smart phone or similar device.
- Your annual fishing license is valid from March 1 of a given year through March 31 of the following year.

To purchase a fishing license you must have:

- A valid Michigan Driver's License; or
- A valid Michigan ID Card (issued by the Secretary of State); or
- A valid driver's license from your state of residency; or
- A DNR Sportcard (issued by license dealers). If the information on your DNR Sportcard from a previous year is still accurate, you may continue to use it. NOTE: when purchasing a DNR Sportcard you will be asked to provide two proofs of Michigan residency.

To qualify for a resident fishing

license, you must:

- Be a person who resides in a settled or permanent home or domicile within the boundaries of this state with the intention of remaining in this state, or
- Be a full-time student at a Michigan college or university, and reside in Michigan, or
- Serve full-time in the U.S. Military and be either officially stationed in Michigan or maintain residency in Michigan.

The ownership of land in Michigan by itself is not qualification for a resident license.

Other special provisions:

U.S. Military Personnel: Fishing license fees are waived for full-time, federal, active-duty U.S. military personnel who have maintained resident status. The individual must present military ID,

leave papers, duty papers, military orders or other evidence verifying that he/she is an active-duty member of the military, along with a valid Michigan driver's license or voter registration card. This license, available at DNR Customer Service Centers (see p. 73) and at license retail outlets statewide, is valid for the license year. Military members receiving a free license must present the license, along with proof of military status, if requested by a Conservation Officer. **NOTE:** nonresident, active-duty military personnel officially stationed in Michigan qualify for Michigan resident rates.

Michigan Veterans with Disabilities: A resident veteran with a disability is eligible to obtain a fishing license, that does not require a separate application, free of charge if one of the following conditions is met: the person has been determined by the U.S. Department of Veteran Affairs to be permanently and totally disabled as a result of military service and entitled to veterans' benefits at the 100% rate, for a disability other than blindness, or the person has been rated by the U.S. Department of Veteran Affairs as individually unemployable.

Residents who are blind: A resident who is declared legally blind is eligible to purchase the senior fishing license.

Persons with developmental disabilities or residents of a home for the aged (licensed under the Public Health Code): A developmentally disabled individual or a resident of a home for the aged licensed under the Public Health Code may obtain a permit from the DNR to fish without a license if the developmentally disabled individual or the resident of the licensed home for the aged is a member of a group accompanied by 1 or more adults who hold a valid license to fish. Permits are available at DNR Customer Service Centers (see p. 73).

Automatically Renew! When you purchase your 2023 Michigan fishing license online you can choose to automatically renew in 2024!

Visit Michigan.gov/DNR and be sure to "turn on" auto renew when you see the button at checkout.

On

Description of Inland Waters

Inland waters are all waters within the jurisdiction of the state except the Great Lakes, and the bays and connecting waters. The connecting waters between Lake Superior and Lake Huron include that portion of the St. Marys River located within this state. The connecting waters of Lake Huron and Lake Erie include the St. Clair River (begins at the Fort Gratiot Light), Lake St. Clair and the Detroit River (beginning at the imaginary line extending due south of the Windmill Point Light, Wayne County, and ending at the imaginary east-west line drawn through the most southerly point of Celeron Island). Inland waters include all inland lakes, streams and tributaries to the Great Lakes.

Closed Seasons (Spawning Closures)

Michigan prohibits fishing for various species at certain times of the year. These seasonal closures generally coincide with spawning periods and are often referred to as spawning closures. Many anglers and managers tend to think of these regulations as providing specific protection to spawning fish, and the timing and length of closed seasons are generally related to the timing and duration of spawning seasons. These closures are indicated by lake or stream in the county listing (see pp. 12-14, 28-31 and 48-65). Lakes and streams are closed to all fishing during the period listed.

Native American Fishing on Inland Waters

Federal treaties exist between the United States government and tribes residing in Michigan. Although the entire State of Michigan is covered by treaties, only two treaty areas are currently subject to fishing by tribal governments. The Treaty of Washington, signed in 1836, covers the eastern Upper Peninsula and the northern Lower Peninsula of Michigan. The Treaty of La Pointe, signed in 1842, covers the western Upper Peninsula and areas of northern Wisconsin.

Seasons and possession limits for tribal members may differ somewhat from state regulations. In addition, under a permit system, tribal members may use spears and may place impoundment nets on designated public waters. The use of gill nets is prohibited in inland waters. If you encounter these activities, do not disrupt the fishers or interfere with their nets. For more information please visit **Michigan.gov/TribalCoordination.**

DID YOU KNOW: Violators of fishing rules & regulations can face fines, jail time, loss of fishing equipment and/or revocation of their fishing license?

Species	Fine	Jail	Revocation of License / Permit
Violation under section 41105 Fish - 1st Offense	Up to \$100 (1st offense); OR	Up to 60 days (1st offense)	Optional
Violation under section 41105 Fish - 2nd or Subsequent Offense	\$50 - \$250; OR	20-90 days	Optional
Violation under section 48702a* Fish - 1st Offense	\$500 - \$1,000 (plus costs of prosecution)	Up to 93 days	Required
Violation under section 48702a* Fish - 2nd or Subsequent Offense	\$1,000 - \$2,500 (plus costs of prosecution)	Up to 1 year	Required

*NOTE: Violations under section 48702a could lead to a fine, jail or both.

Artificial Flies: Known as wet and dry flies, streamers, or nymphs, is defined as a single-pointed hook, or not more than two single-pointed hooks connected in-line (the second hook commonly known as a stinger hook), crafted with natural, artificial and/ or synthetic materials attached to the hook with thread. An artificial fly may not include a spinner, spoon, scoop, lip or any other fishing lure or bait attached. Material of any type cannot be attached above the eye of the hook. The fly or leader may be weighted, but no weight shall be attached to the terminal tackle in a manner that allows the weight to be suspended from or below the hook. Singlepointed hooks are restricted to measuring 1/2-inch or less from point to shank.

Artificial Lure: A manmade lure manufactured to imitate natural bait. Artificial lures include spoons, spinners, flies and plugs made of metal, plastic, wood and other non-edible materials. They also include plastic products made to resemble worms, eggs, fish and other aquatic organisms. **NOTE:** On the following waters from Aug. 1 - Nov. 15, terminal fishing gear is restricted to single-pointed hooks or jigs, measuring 1/2-inch or less from point to shank or treble hooks 3/8-inch or less from point to shank ONLY when attached to a body bait, plug, spinner or spoon. An artificial lure is not a device primarily constructed of lead: all waters of the Betsie R. (Benzie and Manistee Cos.), all waters of Bear Cr. (Manistee Co.), the Manistee R. from Tippy Dam downstream to Railroad Bridge below M-55 (T22N, R16W, S31; Manistee Co.), Big Sable R. from mouth upstream to Hamlin Lake Dam (Mason Co.), all waters of the Pere Marguette R. (Lake, Mason, Newaygo and Oceana Cos.), all waters of the Little Manistee R. (Lake, Manistee and Mason Cos.), White R. from mouth upstream to Hesperia Dam (Muskegon and Oceana Cos.), all waters of N. Br. White R. (Muskegon and Oceana Cos.) Muskegon R. upstream to Croton Dam (Muskegon and Newayago Cos.), and all waters of the N. Br. Pentwater R. (Mason and Oceana Cos.), S. Br. Pentwater R. upstream to Hart Dam (Mason and Oceana Cos.).

Cast Net: A net without walls or sides that is thrown to take minnows, alewife, smelt and shad in the Great Lakes and Connecting Waters. There is no restriction on the size of cast nets allowed.

Catch-and-Immediate-Release (CIR): The act of returning fish immediately to the water without injury and without holding in a livewell or similar device. Anglers may continue to fish CIR given they have reached their daily possession limit for a given species.

Chumming: Luring or attracting or attempting to lure or attract fish by scattering organic material into the water (see p. 11). Material commonly used as chum includes fish eggs, corn, rice, noodles, oatmeal and maggots (see the NOTE in the top row of the table on p. 43). **Competitive Fishing Event:** Any organized competition among anglers involving prize distribution or the declaration of a winner that is not defined as a fishing tournament with specific rules applying to that particular event (see p. 70).

Daily Possession Limit: The total number of fish, amphibians or reptiles that may be caught and retained in one calendar day and includes those that are consumed or given away. See also Possession Limit (see p. 9).

Dates: Whenever dates are listed they are considered inclusive.

Designated Trout Lake: Any lake so designated by law, that contains a significant population of trout or salmon. All Type A and Type D lakes are designated trout lakes (see p. 24 and 48-65).

Designated Trout Stream: Any stream, so designated by law, that contains a significant population of trout or salmon. All of the following: Type 1, Type 2, Gear Restricted Streams, and Brook Trout Research Areas, and most Type 3 and Type 4 waters are designated trout streams (see pp. 42-65).

Dip Net: A square net constructed from a piece of webbing of heavy twine, hung on heavy cord or frame so as to be without sides or walls, and suspended from the corners and attached in such a manner that when the net is lifted no part is more than 4 feet below the plane formed by the imaginary lines connecting the corners from which the net is suspended. As used in fishing, it shall be lowered and raised vertically as nearly as possible (also referred to as a drop net or umbrella net) (see p. 23).

Dropper Line: A line in addition to the main fishing line that contains a hook. Dropper lines are usually attached to the main line.

Drop-Shotting: Using a weight suspended below a single-pointed hook that is tied directly to the main fishing line (see p. 10).

Drowned River Mouth Lakes (Type F): A lakelike area of a river where it enters the Great Lakes. Considered inland waters and are listed in Note 2 on p.18.

Eviscerated: To have internal organs removed from the body cavity or have gills severed to ensure the organism is dead.

Fishing License: A required item for any resident or nonresident angler age 17 or older targeting fish, amphibians, crustaceans or reptiles in Michigan. Annual licenses are valid from March 1 of a given year through March 31 of the following year (see pg. 2).

Fishing Season: The period of time a body of water is open to fishing. It is unlawful to fish in any body of water outside of the fishing season.

Fishing Tournament: An organized, competitive fishing event among anglers, or teams of anglers,

Cisco: Also known as lake herring.

with specific rules applying to that particular event. See also *Fishing Tournament Information* on p. 70.

Fishing Tournament Information System: An electronic system fishing tournament directors use to register their fishing tournaments (see p. 70).

Great Lakes Connecting Waters (Connecting Waters): Specific bodies of water in Michigan that connect the Great Lakes. The designated connecting waters are *L. St. Clair, St. Marys R., St. Clair R.* (begins at the Fort Gratiot Light) and the *Detroit R.* (begins at the imaginary east/west line extending due south of the Windmill Point Light, Wayne Co., and ending at the imaginary east/west line drawn through the most southernly point of Celeron Isl.). NOTE: Portage/ Torch Lakes (Houghton Co.) are **not** designated as Great Lakes Connecting Waters.

Hand Net and Landing Net: A mesh bag of webbing or wire, suspended from a circular, oval or rectangular frame attached to a handle. These are the most common fishing nets used in Michigan (see p. 23).

Hook & Hook Gap Measurement:

A single, double or treble pointed hook. All hooks - single, double or treble pointed and attached to a manufactured artificial lure shall be counted as 1 hook. Please refer to diagram to the right. The same method is used for single



and multi-pointed hooks.

Inland Trout & Salmon Regulation Maps:

Maps are available online to assist anglers in identifying which trout and salmon regulations apply on specific stream reaches and inland lakes categorized by Type. The maps are posted at **Michigan.gov/Fishing.**

Inland Waters: All waters in Michigan EXCEPT the Great Lakes and the Great Lakes Connecting Waters.

Minnows: Chubs, shiners, dace, stonerollers, sculpins (muddlers), mudminnows, and suckers of a size used for bait in hook-and-line fishing. See p. 10.

Mutilated Fish: A fish that is unidentifiable or cannot be measured.

Possession Limit: In addition to 1 day's daily possession limit of fish, a person may possess an additional 2 daily possession limits of fish **taken during previous fishing days** provided the additional limits of fish are processed (canned, cured by smoking or drying, or frozen). This provision does not apply to lake sturgeon or muskellunge. Anglers who have not attained the age of 17 are entitled to the possession limit even though they do not have a fishing license. A person fishing waters bordered by other states or provinces AND possessing multiple fishing licenses may possess the limit allowed for

ONLY ONE license while in transit. When fishing in Michigan waters, Michigan possession and size limits must be followed.

Possession Season: The portion of the fishing season during which it is legal to harvest fish.

Protected Slot Limit: Prohibits the possession or harvest of fish that fall within a protected minimum and maximum size interval (see p. 14).

Reporting Requirements for Lake Sturgeon & Muskellunge: Any angler who harvests a lake sturgeon or muskellunge is required to report the harvest within 24 hours of the time of the catch. Anglers can report their harvest online (*Michigan. gov/RegisterFish*), on the DNR Hunt Fish app, by calling 888-636-7778, or in person at any DNR Customer Service Center (see p. 73) during normal state business hours with advance notice of arrival.

River vs. Stream: The same regulations apply whether a body of water is designated as a river or a stream. They are regulated the same in Michigan.

Round Whitefish: Also known as Menominee.

Snag or Snagging: Taking or attempting to take a fish in a manner or methods where the fish does not take, or have the chance to take, the hook voluntarily in its mouth. Snagging shall include, but not be limited to, fishing by manipulating a hook or hooks and other tackle or lures, whether baited or not, in such a manner as to pierce or hook a fish in any part of the body, circumventing the voluntary action of the fish to take the bait or lure in the mouth.

Tournament Registration: Following the appropriate process to register bass and walleye tournaments or muskellunge competitive fishing events with the department (see p. 70).

Trapping: Catching or taking fish by use of a device, such as a cage or net, designed to capture a fish or animal.

Type: Refers to the regulation category that an inland stream or inland lake is classified as. Inland Trout & Salmon Lake Regulations are categorized as Types A - F. Inland Trout & Salmon Regulations are categorized as Types 1 - 4, Brook Trout Restoration Areas (BTRA) and Gear Restricted Streams (GR). The regulations for each category can be found on pages 42-65.

Weir: A fence or structure set in water to block or retain fish.

Youth Fishing License: a voluntary fishing license for young anglers under 16 years of age. All youth fishing licenses sold result in a federal match (of \$9 per license) garnering additional funding to be used for sport fishing programs in Michigan. **Artificial Lights:** Artificial lights may be used for fishing; however, artificial lights may not be used to spear frogs (see p. 22).

Bait: Any fish and frogs may be used as bait when legally taken and possessed, EXCEPT lampreys, live carp, goldfish or live gobies. Wigglers (mayfly nymphs) and other aquatic nymphs and larvae also may be used for bait, but may not be taken from any trout stream except for personal use on the same stream. Crayfish may be taken for bait and personal use (see below). See exceptions on the Michigan Wisconsin Boundary Waters (see pp. 24-25). To help reduce the spread of invasive species, anglers are reminded to properly dispose of all bait containers including worms and soil, crayfish and minnows in a trash receptacle. **NOTE:** Bait fish may only be used in the waters where collected.

Bow Fishing: Bow and arrow and crossbow may be used on certain waters for certain species. See Table 3 Bow and Spear Fishing Regulations on pp. 16-17.

Crayfish: Native crayfish may be harvested in all waters as long as the water body is open to fishing. In designated trout waters, crayfish may only be taken during the fishing season for trout. Anglers may use traps, nets, hook-and-line or hands to harvest cravfish. All cravfish traps must bear the owners name and address. There is no minimum size limit or possession limit. Crayfish species not native to Michigan waters, including (but not limited to) red swamp crayfish (Procambarus clarkii) may not be used for bait, whether alive or dead, on any waters of this state whether those waters are public or private. However, rusty crayfish may be harvested live for personal consumption, or harvested and used as bait if they are dead. On Michigan-Wisconsin boundary waters, crayfish may not be possessed or used for bait, whether alive or dead.

Dip Nets: Dip nets may be used for bowfin, carp, longnose gar, smelt and suckers in waters that are not designated trout streams. A permit is required if equipment is to be left overnight. See Table 5 General Netting Regulations, p. 23.

Drop-Shotting: The practice of having a weight suspended below a single-pointed hook that is tied directly to the main fishing line is lawful on inland lakes, drowned river mouths (see p. 18), Great Lakes and Great Lakes Connecting Waters only. This gear may not be used on rivers or streams.

Gaffs: Gaffs may be used to help land lawfully hooked fish on all waters EXCEPT on a designated trout stream. Never use a gaff on fish that are not legal to harvest or fish you plan to release.

Hand Nets: Hand nets of any handle length may be used to help land lawfully hooked fish. Hand nets may also be used to take bowfin, carp, longnose gar, smelt and suckers. See Table 5 General Netting Regulations, p. 23. Hook-and-Line Fishing: Fish not hooked in the mouth must be returned to the water immediately. No more than 3 lines per person (including tip-ups) or more than 6 hooks or lures may be used. All hooks attached to an artificial bait or "night crawler harness" are counted as 1 hook (EXCEPTION: for crappie/ perch rigs and umbrella rigs each hook is counted separately as part of total allowed). Hooks must be baited or attached to an artificial bait. All tip-ups and other similar devices must be marked with the name and address of the owner in legible English, either directly on the object or securely fastened to it by a plate or tag. All lines must be under immediate control. Hook and size regulations exist on certain streams (see Exceptions to General Regulations by County, pp. 28-31).

Hoop Nets: May be used for burbot only on certain waters Dec. 15 – last day of Feb. A permit is required through a local DNR office. See Table 5 General Netting Regulations p. 23. Hoop nets shall be no larger than 36" in diameter, and no longer than 7' in length.

Minnows for Personal Use: Minnows for personal use may only be taken with hook-and-line, seines, dip nets, hand nets and traps with a valid fishing license and may only be used in the waters where they are collected. In designated trout lakes and streams, minnows may only be taken during the open season for trout by hook-and-line or minnow traps. NOTE: Minnows may not be taken from LEELANAU CO .: Hatlem's Cr. Gear restrictions are as follows: seines must not be over 12 feet by 4 feet; hand nets not over 8 square feet and without sides or walls; and minnow traps not over 24" long and need to have a funnel opening no larger than 1 1/2". Minnow traps must bear the owner's name and address. Cast nets may be used to take minnows, alewife, smelt and shad in the Great Lakes, L. St. Clair, and the Detroit R., St. Clair R., and St. Mary's R.

Spearing: Hand, rubber or spring-propelled spears may be used for certain species. See Table 3 Bow and Spear Fishing Regulations pp. 16-17.



It Is Unlawful To:

Chum with organic material in all stream types as indicated on p. 43.

Possess or transport any live transgenic (genetically engineered) organism or any live specimen of the following non-native fish, crayfish, or f reshwater mollusk: bighead carp, black carp, silver carp, grass carp (white amur), members of the snakehead family (Channidae), Wels catfish, bitterling, stone moroko, zander, lde, Japanese weatherfish, rudd, tench, Eurasian ruffe, tubenose goby, round goby, red swamp crayfish, yabby crayfish, rusty crayfish (except for personal consumption as noted on p.10), killer shrimp, zebra mussel, golden mussel or quagga mussel. To do so may result in civil fines up to \$10,000.

Use red swamp crayfish for bait, whether alive or dead, on any waters of this state (see p. 10).

Import, plant or transplant live fish including viable eggs of any fish without permit.

Buy or sell fish or parts of fish, reptiles, amphibians or crayfish taken under a sport fishing license.

Take fish for the sole purpose of removing the eggs.

Harvest, attempt to harvest, or possess any threatened or endangered species except as authorized by the DNR. For more information, look at Michigan's Rare Plants & Animals list at *mnfi.anr.msu.edu/species*.

Harvest or attempt to harvest freshwater mussels (clams or bivalves) whether living or dead, including the shell or parts thereof, from any waters of the state.

EXCEPTION: A special cultural or collectors permit may be obtained from the DNR for the taking of freshwater mussels.

Use multi-pointed hooks exceeding %" between point and shank and/or single-pointed hooks exceeding 1/2" between point and shank on all streams (including tributaries to the Great Lakes) from Aug. 1 - May 31.

Use lures exceeding one ounce on all streams from Aug. 1 to May 31 except when fishing in the Detroit R., St. Clair R., and St. Marys R.

Possess or sell a multi-pointed hook with a weight permanently attached.

Take or possess on any waters over which this state has jurisdiction any fish that is so mutilated that the identification or measurement of that fish is impossible.

Possess more than the Michigan daily possession limit when fishing in Michigan waters, even if holding licenses from more than one state or province.

Commercially take, possess or sell rusty crayfish in Michigan.

Commercially take amphibians or reptiles in Michigan.

Disturb or remove reptile eggs from the wild without a permit.

Fish for any species or possess fishing devices along a stream or lake closed to fishing.

Fish with your hands, firearms, explosives, setlines, poisons or methods other than lawful fishing methods.

Fish anywhere in a fish ladder or within 100 feet of a lamprey control weir.

Use a net to take a fish within 100 feet of a dam (landing nets are allowed to secure a legally hooked fish).

Use a seine for any species other than minnows.

Use cast nets in any inland water.

Shoot reptiles or amphibians with a firearm (including spring, air or gas propelled), bow and arrow or crossbow.

Have a weight rigidly attached to a multi-point hook, or suspended from a multi-point hook.

Fish on a river or stream (see NOTE 2, p. 18) using a weight suspended below any hook, unless the hook is on a dropper line (a leader) that is at least 3" long.

Fish on a drowned river mouth (Type F) using a weight suspended below any multi-pointed hook or single-pointed hooks exceeding a 1/2" between point and shank (see NOTE 2, p. 18).

Deposit litter, fish offal or any foreign matter in any waters of the state or any lands, private or public.

Take or attempt to take fish outside of the open season for that species (unless there is a specified CIR season for that species).

Commercially harvest wigglers from any state waters from June 1 – Sep. 1.

Snag a fish, attempt to snag a fish, or possess a fish that was snagged.

Possess a Prohibited or Restricted Species, the possession of a fish species listed as prohibited or restricted per MCL 324.41301 or Invasive Species Order Amendment No. 1 of 2020 is prohibited unless it is eviscerated or adheres to criteria described within MCL 324.41301(2).

GENERAL FISHING REGULATIONS

This table provides general statewide regulations for the species listed. **However, there are many waters in the state that have fishing regulations which differ from those in this table.** For instance, it is unlawful to possess fishing gear or fish for suckers on designated trout waters during the closed fishing season. Please refer to the Michigan-Wisconsin Boundary Waters (see pp. 24-25), Sylvania Wilderness Area (see p. 26), Exceptions to General Regulations by County (see pp. 28-31), and Inland Trout & Salmon Regulations (pp. 42-65) for exceptions. Table notes are found on pp. 13-14. ATTENTION ANGLERS: There are regulations requiring all bass <u>and</u> walleye tournaments <u>and</u> muskellunge contests be registered (see p. 70).

Table 1: General Fishing Regulations

	-		5 5	
Species (NOTE 1)	Minimum Size (inches)	Daily Possession Limit	Possession Seasons	
Largemouth Bass Smallmouth Bass (NOTE 2)	14"	5 in any combination	 3rd. Sat. in June - Dec. 31: L. St. Clair, St. Clair, R., Detroit R. (See NOTE 2) Sat. before Memorial Day - Dec. 31: All other waters including Gr. Lakes (except those listed in NOTE 2) 	
Walleye (NOTE 3)	15"	5	May 15 – March 15: Upper Peninsula Gr. Lakes and inland waters, and St. Marys R.	
Northern Pike (NOTE 4)	24"	2	Last Sat. in April – March 15: Lower Peninsula inland waters Open All Year: Lower Peninsula Gr. Lakes, L. St. Clair, St. Clair R. and Detroit R.	
Flathead Catfish	15"	5		
Channel Catfish	12"	10	Open All Year	
Muskellunge (including Tiger Muskellunge) (See NOTE 4)	42" (See NOTE 4 for exceptions)	Only 1 per angler per license year (Mandatory Registration)	 1st Sat. in June – March 15: All Gr. Lakes and inland waters and St. Marys R. 1st Sat. in June – Dec. 31: L. St. Clair, St. Clair R. and Detroit R. 	
Yellow Perch (NOTE 5)		25		
Sunfishes (NOTE 6)		25 in any combination of the listed species		
White Bass	No size limit	25 on Gr. Lakes, L. St. Clair, St. Marys R., St. Clair R., and Detroit R. 10 on inland waters	Open All Year	
Cisco, Lake Whitefish, Round Whitefish (NOTE 7)		10 in any combination on Gr. Lakes, Connecting Waters and Type F lakes, 5 in any combination on other inland waters		
Lake Sturgeon	PI	ease see Table 2, p. 15	for Lake Sturgeon Regulations	
Smelt	No size limit	2 gallons	Open All Year (See p. 23, Table 5 for Netting Regulations)	
All others (NOTE 8)	No size limit	No possession limit	Open All Year	

NOTES for Table 1

NOTE 1 - All Warmwater Fish:

Warmwater fish include all species listed in this table. Regulations for trout and salmon on inland waters are provided on pp. 42-65 and Great Lakes trout and salmon on pp. 18-21.

NOTE 2 - Largemouth & Smallmouth Bass:

Catch-and-Immediate-Release (CIR) seasons: CIR fishing for bass is allowed all year on all waters, unless otherwise closed to fishing. All bass caught must be immediately returned to the water (see **Definitions & Terms** pp. 8-9).

On **L. Michigan**, within one-half mile of the following islands of the Beaver Island Archipelago: Beaver, Garden, High and Hog, (**Charlevoix Co**.) the possession season is July 1 - Dec. 31 and open to bass CIR all year.

NOTE 3 - Walleye:

L. Huron waters of MH-4 (see p. 20) including Saginaw Bay and lower Saginaw R. (Bay and Saginaw Counties) from the mouth of the river, upstream to the West Center Street (Douglas G. Schenk) Bridge. Effective January 1, 2023 the possession season for walleye shall be open all year. The daily possession limit for walleye is 8 with a 13" minimum size limit. Any changes will be announced online at Michigan.gov/fishing and in a prerecorded message at 888-367-7060.

L. Erie, Detroit R., L. St. Clair and St. Clair R.: The daily possession limit is 6 walleye through April 30, 2024. The daily possession limit for walleye will be set on May 1, 2024. The daily possession limit will be announced on the DNR website (*Michigan. gov/Fishing*) and in a prerecorded message at 888-367-7060. Minimum size limit for walleye: L. Erie, Detroit R. L. St. Clair and St. Clair R. - 15".

L. Michigan waters of Little Bay de Noc (Delta Co.): No more than 1 walleye over 23" may be possessed in daily limit north of a line drawn from Peninsula Point Lighthouse to the mouth of the Bark R.

L. Michigan waters of Green Bay (Menominee Co.): from the mouth of the Menominee R. northward to latitude/longitude (45.5505, -87.2637) located approximately 10 miles north of the Cedar R. from March 2 - Fri. before 1st Sat. in May the daily possession limit is 1 walleye and from the 1st Sat. in May - March 1 the daily possession limit is 5 walleye.

Cheboygan R. from the south end of the outermost breakwall at Mullett L. downstream to Cheboygan Dam, and Black R. from Alverno Dam downstream to its confluence with the Cheboygan R.: the possession season for walleye shall be May 15 - March 15. **Ontonagon R. (Ontonagon Co.):** No more than 1 walleye over 23" may be possessed in daily possession limit.

Portage and Torch L. systems (Houghton Co.): No more than 1 walleye over 23" may be possessed in daily possession limit.

NOTE 4 - Muskellunge & Northern Pike: Muskellunge Mandatory Reporting Requirement: Anglers who harvest a muskellunge can report it by going online to *Michigan.gov/ RegisterFish* or by calling 888-636-7778. For more information, see p. 9.

Muskellunge harvest is limited to only 1 muskellunge per angler per year (April 1 -March 31).

Catch-and-Immediate-Release (CIR) seasons: CIR fishing for muskellunge is allowed all year on all waters, **unless otherwise closed to fishing**. All muskellunge caught must be immediately returned to the water (see **Definitions & Terms** pp. 8-9).

Special Muskellunge Regulations:

50" Minimum Size Limit Waters:

Antrim: L. Bellaire (including all tribs upstream to Bellaire Dam), Clam L. (including all tribs), Torch L. (including all tribs); Antrim & Grand Traverse: Elk L. (above Elk Rapids Dam, including all tribs); Antrim, Grand Traverse & Kalkaska: L. Skegemog (including all tribs); Barry: Thornapple L. (from McKeown Rd. to Barger Rd.); Iron: Chicagon L. (including all tribs).

46" Minimum Size Limit Waters:

Antrim: Beals L. (including all tribs), Benway L. (including all tribs), Ellsworth L. (including all tribs), Hanley L. (including all tribs), Scotts L. (including all tribs), Wilson L. (including all their tribs), Intermediate L. (from Bellaire Dam upstream, including all tribs); Antrim & Charlevoix: Saint Clair L. (including all tribs), Sixmile L. (including all tribs); Barry: Gun L.; Cheboygan & Presque Isle: Black L. (including all tribs); Cheboygan: Black R. (including all tribs upstream to Kleber Dam), Mullett L., Indian R., Burt L., Cheboygan R.; Cheboygan & Emmet: Crooked R. (downstream from Crooked Lake confuence); Chippewa: St. Marys R. (from compensating gates downstream to DeTour/ Drummond Island Ferry Docks); Kent: Grand R. (downstream from Sixth Street Dam);Murray L.; Ottawa: L. Macatawa, Grand R. (downstream from Sixth Street Dam); Muskegon: Mona L.

38" Minimum Size Limit Waters:

Luce: Tahquamenon R. and tribs (upstream from Upper Falls); Van Buren: Round L.; Hillsdale: L. Diane.

Table 1 NOTE 4 (continued) Special Muskellunge & Northern Pike Regulations:

Lakes with Muskellunge & Northern Pike possession seasons from the first Sat. in June - Nov. 30: Barry: Thornapple L. (from McKeown Rd. to Barger Rd.) Lenawee: L. Hudson.

Special Northern Pike Regulations:

Waters with 24" – 34" protected slot limit on Northern Pike and daily possession limit of 2 Northern Pike: Alger: Grand Sable L. Allegan: Pine Cr. Flooding Cass: Magician L. Kalamazoo: Long L. (T3S, R10W, S17/18/19/30) Kent: Bass L. (T10N, R9W, S12/13/14), and Wabasis L. Luce: Blind Sucker Flooding and Bodi L. Montcalm: Townline and Sand L. Van Buren: Magician L.

Waters where up to 5 Northern Pike of any size may be taken with only 1 greater than 24" allowed in the daily possession limit: Alcona: Badger L. and McCollum L. Alger: Echo, Nawakwa, Trout and 16 Mile Lks and Au Train Basin. Antrim: Beals, Benway, Ellsworth, Hanley, Scotts, Six Mile, St. Clair, and Wilson Lks. Baraga: Vermillac (Worm) L. Benzie: Long L. Charlevoix: Deer, Fox, Geneserath, Six Mile, and St. Clair and Susan Lks. Cheboygan: Black L., Black R. (upstream of Tower Dam includes Tower Pond and tributaries), Paradise (Carp), Silver and Wildwood Lks. Chippewa: Frenchman and Trout (Carp) Lks. Clare: Eight Point L., Little Long L., Long L. and L. Thirteen Crawford: Big Creek Imp., River and Pickerel Lks. Delta: Carr, Chicago, Hamilton (McDonald), Lyman and Round (T43N, R20W, S1) Lks, and Escanaba R. (upstream from first dam at US-2) Dickinson: Hamilton L., L. Louise, L. Mary and Sawyer L. Emmet: Crooked L., French Farm and O'Neal L. Floodings, Paradise (Carp) L. and Pickerel L. Gladwin: L. Lancelot, L. Lancer and Wiggins L. Gogebic: African (Big and Little), Chaney, Cisco, Clearwater, East Bay, Fishhawk, Indian, L. Gogebic, Lindsley, Morley, Poor, Record, Sunday L. and Thousand Island Lks. Grand Traverse: Boardman L. and L. Dubonnet. Houghton: Prickett Imp. and Rice L. Ionia: Long L. Iron: Bass L., Bone, Brule, Buck, Indian, Iron, L. Mary, Paint L., Perch L. Railroad, Runkle, Shank L., Sunset and Winslow Lks., Paint R. Pond (downstream of Horserace Rapids and upstream of Frog Island), Hemlock Falls and Michigamme Reservoir, Michigamme Falls and Peavy Reservoir, L. St. Kathryn, Deer R., Net R., and Net R. Wide Waters. Kent: Scram L. Keweenaw: Schlatter L. Leelanau: Florence L. (S. Manitou Is.). Luce: East L., Kaks L. and Muskallonge L. Mackinac: East, Millecoguins and South Manistigue Lks. Manistee: Bar and Chief Lks. Marguette: Bass (East), Cedar, Engman, Shag (Big) and Witch Lks., Dead R. Storage Basin, Middle Br. Escanaba R., Big West Br. Escanaba R. mainstream downstream to Boney Falls Basin (except Greenwood, Schweitzer and Cataract Reservoirs) Mason: Hackert (Crystal) L. Mecosta: Canadian Lks. (in T14N, R8W, S20, 29, 30; north of Pierce Rd. and south of Buchanan Rd. in S19), Haymarsh and Horsehead Lks. Menominee: Bass L., Shakey Lakes Chain (Baker, Beecher, East, Long, Resort and Spring Lks.), Westman Imp. Missaukee: Missaukee L. Montcalm: Crystal L. and Indian L. Montmorency: Robarge L., East and West Town Corner and Pug Lks., North and South Tomahawk Lks., Black R. and tributaries. Muskegon: Big Blue L. Newaygo: Bills L., Diamond, Emerald, Kimball, Nichols, Pickerel, Ryerson (Long) and Sylvan Lks. Oceana: Round (Wykof) L. Ogemaw: East Twin Lake, L. Ogemaw and Sage L. Osceola: McCoy L., L. Miramichi, Diamond, Rose and Wells Lks. Oscoda: McCollum L. and Pickerel L. Ontonagon: L. Gogebic. Otsego: Black R. and tributaries. Presque Isle: Black L., Francis and Orchard Lks., Ocqueoc R. and tributaries, Ocqueoc Watershed Lakes (Ann, Bullhead, Ella, Emma, Ferdelman, Gorman, Horseshoe, Lost, Louise, Lower and Upper Barnhart, May, McIntosh, Moore, Mud and Nettie, and Ocqueoc Lks.), Black R. and tributaries and Tomahawk Flooding, Roscommon: L. St. Helen, Cut R. (from the river mouth at Houghton L. upstream to CO 100 just downstream of Higgins L.), L. James, Houghton L., Backus Cr. from the stream mouth upstream, including all tributaries, Little Mud L. Flooding, Backus Cr. Flooding, and Backus L. Flooding. Schoolcraft: Boot, Colwell L., Crooked, Gulliver L., Kennedy, MacDonald L., Stanley and Thunder Lks., Worchester (Wolf) L. Seney National Wildlife Refuge Pools: contact Refuge office (906-586-9851). Wexford: Pleasant L. and Stone Ledge L.

Waters where up to 5 Northern Pike 24" or greater allowed in the daily possession limit: Lake St. Clair, St. Clair R., and Detroit R.

NOTE 5 - Yellow Perch:

L. Erie: The daily possession limit for yellow perch is 50.

L. Gogebic (Gogebic and Ontonagon Cos.):

The daily possession limit for yellow perch is 25 with no more than 5 yellow perch 12" or greater.

NOTE 6 - Sunfishes:

Includes: black and white crappies, bluegill, green and hybrid sunfish, longear, pumpkinseed, redear, rock bass and warmouth.

NOTE 7 - Round Whitefish:

In Lake Superior the daily possession limit shall include up to an additional ten (10) round whitefish.

NOTE 8 - Other Species:

Those species not listed above and not considered trout or salmon or threatened and endangered species which are protected from harvest. Lake sturgeon harvest is limited to only 1 lake sturgeon per angler per year (April 1 - March 31). Harvest of lake sturgeon is limited to the waters of the state listed in the table below. Spearing for lake sturgeon is prohibited, except in Black Lake (**Cheboygan & Presque Isle Cos.**), during a special winter season; pre-registration is required. For more information, visit *Michigan.gov/Sturgeon*.

Mandatory Reporting Information for Harvesting a Lake Sturgeon

An angler who harvests a lake sturgeon is required to report the harvest within 24 hours. Anglers can report their harvest online (*Michigan.gov/RegisterFish*), by calling 888-636-7778, or in person at any DNR Customer Service Center (p. 73) during normal state business hours with advanced notice of arrival. **EXCEPTION:** Lake sturgeon harvested from Black Lake (**Cheboygan & Presque Isle Cos.**) must be immediately registered on-site with DNR personnel.

Table 2: Lake Sturgeon

Hook & Line Fishing Only (except as indicated above)

Waters	Seasons	Regulations and Size Restrictions
Detroit River	Fishing Season: July 16 - March 15	All lake sturgeon must be released immediately.
Lake St. Clair and St. Clair R.	Fishing Season: July 16 – March 15 Possession Season: July 16 – Sep. 30	Between 42" - 50". Lake sturgeon less than 42" and greater than 50" must be released immediately.
Otsego Lake (Otsego Co.)	Fishing and Possession Season: July 16 – March 15	50" minimum size limit. Lake sturgeon less than 50" must be released immediately.
All MI-WI Boundary Waters (see pp. 24-25 for more details)	Fishing and Possession Season: 1st Sat. in Sep. – Sep. 30	60" minimum size limit. Lake sturgeon less than 60" must be released immediately.
Black Lake (Cheboygan & Presque Isle Cos.)	Fishing and Possession Season: 1st Sat. in Feb. through the following Wed. or until the quota is reached (whichever comes first)	No size limit. All harvested lake sturgeon must be reported immediately to DNR on site. Contact DNR Gaylord office (989) 732-3541 for details.
St. Marys River (Chippewa Co.) From the Soo Locks/Compensating Works downstream to the DeTour Village and Drummond Island ferry terminals to the south, and from Hay Point to Cherry Island then north to the international boundary for the northeast.	Fishing Season: July 16 - March 15	All lake sturgeon must be released immediately.
Portage and Torch Lakes (Houghton Co.) This includes Portage River, Portage Canal and north and south entry.	Fishing Season: July 16 - March 15	All lake sturgeon must be released immediately.
All Other Waters	NO FISHING SEASON	It is unlawful to fish for lake sturgeon, except in the waters listed above.

The seasons, gear, waters and species where a spear, bow and arrow, or crossbow may be used as specified in the table below and lists that follow (except as otherwise prohibited). **Spearing gear shall be limited to:** hand-propelled spear, rubber-propelled spear, spring-propelled spear, bow and arrow, or crossbow. Artificial lights may be used. It shall be unlawful to use a rubber-propelled spear or a spring-propelled spear without being submerged and the spear must be attached to a line not exceeding twenty feet in length. It is unlawful to spear any fish in a waterbody closed to fishing, except as noted in the spearing exceptions list (p. 17). Unless noted otherwise, all general regulations apply for the species listed (see pp. 12-14). **Anglers should contact local enforcement offices for information concerning local weapons ordinances banning the use of bow and arrow or crossbow in some locations.** Maps have been developed to assist anglers in identifying designated trout waters and the regulations associated with each Type as indicated by color scheme and text. Maps are only available online at **Michigan.gov/Fishing.** Fishing in any manner other than hook-and-line is prohibited in National Parks.

Table 3: Bow & Spear Fishing Regulations (for species as indicated below)

Season	Gear	Waters- (NOTE 1)	Species- (NOTE 2)
Open All Year	Spear or bow and arrow or crossbow (as listed above)	ALL WATERS except: Designated Trout Lakes and Streams and Michigan- Wisconsin boundary waters. Also see Spearing Exceptions List below.	Bowfin, Bullheads, Burbot, Carp, Catfish, Cisco, Drum, Gizzard Shad, Goldfish, Grass Carp, Longnose Gar, Smelt, Suckers, Whitefish
Dec. 1 - March 15 (through the ice)	Hand-propelled spear (only)	ALL WATERS except: Designated Trout Lakes and Streams and Michigan- Wisconsin boundary waters. Also see Spearing Exceptions List below.	Northern Pike and Muskellunge (see pp. 13-14 NOTE 4)
Species and location specific (see NOTE 3) for Northern Pike season exception)	Underwater spear (see NOTE 4)	Lake Michigan: waters south of the southernmost pier at Grand Haven Lake Huron: waters south of the southernmost pier of the Thunder Bay River, extending south to the mouth of the St. Clair River (Fort Gratiot Light)	Lake Trout, Northern Pike, Walleye, and

NOTE 1- All Type A and D lakes are Designated Trout Waters. All Type 1 and 2 streams, Gear Restricted Streams, Brook Trout

Restoration Areas, and nearly all Type 3 and 4 streams are Designated Trout Waters (see pp. 42-65). NOTE 2- The term suckers refers to: suckers (longnose, white, northern hog, spotted), redhorse (silver, golden, black, greater, shorthead), buffalo (bigmouth, black), lake chubsucker and quillback

carpsucker. NOTE 3- When using an underwater spear the possession season for Northern Pike shall be July 1 - March 15.

NOTE 4- For underwater spearfishing the following regulations apply:

• All recreational anglers who intend to engage in underwater spearfishing shall request and be issued a free annual underwater spearfishing license (See p. 2 for more information).

• All underwater spearfishing anglers shall provide monthly effort and harvest reports to the Department using an online reporting tool provided by the Department.

• To use an underwater spear in compliance with the table within this order, the angler/diver shall be fully submerged beneath the waters surface when attempting to harvest fish.

• The species and location specific size limits and daily possession limits shall apply.

• Underwater spearfishing shall be prohibited daily from 30 minutes after sunset to 30 minutes before sunrise.

• This activity shall be prohibited within 150 feet of designated swimming areas, boat docks, boat access or egress sites and power intake tubes.

• This activity shall be prohibited where placement of a diver-down flag would restrict boater navigation or access to a boating access site.

• All spearguns shall have the bands unloaded from the spear and the safety on when divers are moving between fishing areas and when entering and exiting the water.

• Use of artificial breathing devices such as scuba, re-breather or similar devices shall be prohibited while underwater spearfishing.

Spearing Exceptions List

Waters Closed to Northern Pike and Muskellunge Spearing

It shall be unlawful to fish by any means other than hook-and-line for northern pike or muskellunge in the following waters:

 Alger: Kingston L.; Alpena/Montmorency: Fletcher Floodwaters; Barry: Lower Crooked L., Thornapple L. (from McKeown Rd. to Barger Rd.); Clare: Budd L.; Clinton: L. Ovid; Delta: Dana L.; Dickinson: East, Island, South, and West Lks (all within Groveland Mines); Iron: Brule and Chicagon Lks., L. Emily, Paint L., Paint (Brule Isle Imp.) Pond, Stanley and Swan Lks.; Kent: Campau and Murray Lks.; Keweanaw: L. Gratiot; Lenawee: L. Hudson; Schoolcraft: Grassy and McKeever Lks.; St. Joseph: Long L. (Fabius Twp. T6S, R12W, S7); Van Buren: Bankson and Round Lks. (Keeler Twp. T4S, R16W, S31).

Waters Closed To Muskellunge Spearing

It shall be unlawful to fish for muskellunge by any means other than hook and line in the following waters: L. Erie, L. St. Clair, Detroit R., and St. Clair R.

Waters with Spearing and Gaff Hook Restrictions

It shall be unlawful to take or attempt to take any species of fish with spearing gear or gaff hook from April 1 – June 15 from the following waters of **Cheboygan Co.:** Black R., Cheboygan R., and Indian R.

L. St. Clair Yellow Perch Spearing

Macomb, St. Clair & Wayne: A hand-propelled spear or bow and arrow or crossbow may be used to harvest yellow perch from Dec. 1 - March 15.

Designated Trout Streams Open To Spring Spearing

The following designated trout streams listed by county are open to the use of spearing gear from April 1 - May 31, for taking bowfin, bullheads, burbot, carp, catfish, cisco, drum, longnose gar, gizzard shad, goldfish, grass carp, smelt, **suckers (as listed on p. 16) and lake whitefish:

Alcona: Bryant Cr. from Vaughn L. downstream to Little L.: Buff Cr.: Sucker Cr. from confluence of Vincent Cr. (T27N, R8E, S9) downstream to Hubbard L. (T28N, R7E, S36); Calhoun: Nottawa Cr. from Calhoun Co. line (T4S, R8W, S31) upstream to T3S, R5W, S35; Rice Cr. South Branch Rice Cr. from confluence of Rice Cr. and Kalamazoo R. (T2S, R6W, S25) upstream to Concord Rd. (Jackson Co.); Chippewa: Trout Cr. downstream of Big Trout L. (T42N, R3E, S31); Prentiss Cr. (T42N, R2E,); Delta: Squaw Cr. downstream of Co. Rd 513; Mackinac: Doe Cr. (T43N, R10W); Foley Cr. downstream of I-75; Hoban Cr. downstream of US-2; Hudson Cr. (T41N, R11W, S8); Martineau Cr. downstream of I-75; McClouds Cr.; Milakokia R. from Milakokia L. downstream to Heinz L.: Norton Cr. from M-135 downstream to South Manistique L.; Nunn's Cr. downstream of Highway M -134; Pearson's Cr. T42N, R1W and R1E; Rabbits Back Cr. downstream of Mackinac Trail: Scrams Cr. (T42N, R11W, S11); Taylor Cr. (T43N, R12W, S2, 11, 12 and 13); Mason: Sable R. from Freesoil Rd. downstream to Custer Rd. (T20N, R16W, S22); Van Buren: Dowagiac R. and tributaries upstream of 50th Street (T4S, R15W, S35); Lake of the Woods Outlet to confluence with Dowagiac R. (T45N, R15W, S34).

The regulations in this table apply to fishing on the Great Lakes for the following species: Atlantic salmon, brook trout (NOTE 1), brown trout, Chinook salmon, coho salmon, lake trout (NOTE 3), pink salmon, rainbow trout (steelhead) and splake (NOTE 3). For regulations that pertain to fishing for trout and salmon on inland waters, see pp. 42-65

Great Lakes Trout & Salmon Regulations

Seasons by Water Type	Minimum Size	Daily Possession Limit (NOTES 1, 2, 3)
Open All Year: (NOTE 3) L. Superior, L. Michigan, L. Erie, L. Huron, L. St. Clair, St. Marys R., St. Clair R. and Detroit R.	10" (NOTES 1, 3) (also see Table 4 and p. 21)	Great Lakes, L. St. Clair, St. Marys R., St. Clair R., and Detroit R.: 5 total in any combination; no more than 3 of any one species, except up to 5 coho, Chinook or pink salmon allowed. On the St. Marys R.: 5 additional pink salmon allowed from last Sat. in April - Sep. 30.

NOTE 1

Brook Trout: For L. Superior, the minimum size limit for brook trout is 20" and possession limit is 1 fish. Within 4.5 miles of Isle Royale (Isle Royale National Park waters), catch-and-immediate-release; no possession.

NOTE 2

Drowned River Mouth Lakes: On the following inland waters trout and salmon regulations are as follows: 5 total trout and salmon in any combination; no more than 3 of any one species, except up to 5 coho or Chinook salmon; minimum size limit is 10"; fishing season and possession season are open all year. For all other species of trout and salmon, the possession season is open all year. Allegan: Kalamazoo and Silver Lks. Benzie: Betsie L. Charlevoix: L. Charlevoix (including Round L.) Manistee: Arcadia, Manistee, and Portage Lks. Mason: Pere Marquette L. Muskegon: Duck, Mona, Muskegon, and White Lks. Oceana: Pentwater, Silver, and Stony Lks. Ottawa: Macatawa and Pigeon Lks.

NOTE 3

Lake Trout and Splake Regulations: Lake trout and splake regulations for the Great Lakes are listed by Lake Trout Management Unit (see Table 4, p. 21). To help identify Management Unit boundaries, a few major ports are listed for each. The map on p. 20 provides a graphic to further define the boundaries. For a complete description of Lake Trout Management Unit boundaries, contact any DNR Customer Service Center (see p. 73) or check online at *Michigan.gov/DNR*.

Michigan's Creel Survey Program

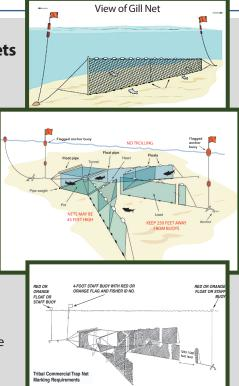
A "creel" is a basket used to collect fish. The Michigan creel survey program is used to collect fish data! When returning from your fishing trip, you may find a creel clerk waiting to interview you and take samples from your fish. Creel clerks collect information about the length of your fishing trip and what fish you caught and released. Biologists use this data to study fish populations, evaluate stocking, and measure the impact of fishing regulations. Creel clerks also want to listen to your concerns and answer questions.

The next time you see a friendly face in a DNR shirt approaching you with a clipboard, introduce yourself! We appreciate your participation in the survey and thank you for your time.



Great Lakes Commercial Fishing or DNR Research Nets

Anglers and boaters on the Great Lakes may encounter commercial fishing gear such as trap nets and gill nets in Michigan waters. All state-licensed or Native American commercial fishing gear are required to be marked with floats or staff/flag buoy combinations depending on the gear type fished and the licensing entity. Anglers and boaters should give wide berth to any markers they see on the water, since the net and anchor lines may extend several hundred feet in any direction from the floats or flags. The diagrams to the right will give sport anglers and boaters an idea about some of the markings they might encounter and assist them in avoiding entanglement of fishing gear or boat propellers (these are just examples). Tampering with commercial fishing gear and DNR fishing nets is illegal and can create safety problems for other boaters on the water




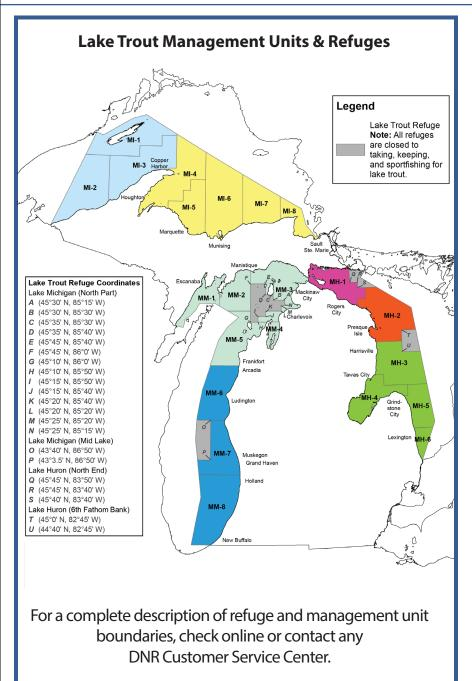
Illustrations courtesy of Michigan Sea Grant

Marked and Tagged Fish

In evaluating fish stocks, the DNR and natural resource partners often mark fish with a visible tag, an internal tag or fin clips. If you catch a marked fish, please go online at **Michigan.gov/EyesInTheField**. Here you will be able to report information about your marked fish, such as: species, length, weight, sex, type of mark, tag number (if applicable), and the date and location of catch. Some tags have an associated monetary reward for their return. Anglers catching a reward-tagged fish should report the tag at **Michigan.gov/EyesInTheField**, and additionally follow any specific instructions on the tag (e.g., contact phone number, address, extraction of internal tag). Please do not remove any tags from Lake Sturgeon.

Many Great Lakes trout or salmon have been marked with a microscopic coded-wire tag implanted in the snout (part of head from behind the eyes forward) of the fish. Fish with these tags can be identified by the absence of the adipose fin. If you catch and keep a trout or salmon with ONLY its adipose fin missing, that fish could have such a tag. Please record the species, length, weight, sex and the date and location of catch; freeze only the snout and take it to your nearest drop off location. Drop off locations can be found at **Michigan.gov**/ **TaggedFish**, along with information about most MDNR fish marking studies.





Great Lakes Boundary Data provided by ESRI

Table 4: Lake Trout & Splake Regulations

For lake trout and splake, the size limit information and the season information is noted in the table below. The daily possession limit for lake trout and splake is 5 in any combination, but no more than 3 of any one species, **EXCEPT** in L. Superior where up to 5 lake trout may be possessed, as noted in Table 4 below.

Any changes will be posted on the DNR website (*Michigan.gov/Fishing*) and in a pre-recorded message at **888-367-7060**.

and in a pre-recorded message at 888-367-7060 .					
Lake Trout Management Unit, Major Ports	Possession Season	Size Restrictions (inches)	Maximum Lake Trout Possession Limit		
LAKE SU	IPERIOR: map color	coded by unit regulations			
MI 1-3: Windigo, Ontonagon, Copper Harbor		The minimum size limit for lake trout and splake	3		
MI 4-8: Big Bay, Marquette, Au Train, Munising, Grand Marais, Pendills Bay, Brimley State Park	Open All Year	Open All Year Shall be 15"; the daily possession limit shall not include more than 1 lake trout 34" or greater.			
LAKE H	IURON: map color co	oded by unit regulations			
MH 1: DeTour, Cedarville, St. Ignace, Mackinaw City, Cheboygan, Rogers City	, Mackinaw Jan. 1 - Sep. 30 The minimum size limit for		2 (See Note)		
MH-2: Presque Isle, Rockport, Alpena, Black R.	Jan. 1 - Sep. 30 (lake trout and splake)	The minimum size limit for lake trout and splake shall be 15".	3		
MH 3-6: Harrisville, Tawas, Grindstone, Harbor Beach, Lexington	Open All Year (lake trout and splake)	The minimum size limit for lake trout and splake shall be 15".	3		
LAKE MI	CHIGAN: map color	coded by unit regulations			
MM 1-5: Menominee, Escanaba, Manistique, Harbor Springs, Charlevoix, Elk Rapids, Traverse City, Northport, Leland, Frankfort, Platte Bay	Jan. 1 - Sep. 30 (lake trout and splake)	The minimum size limit for lake trout and splake shall be 15".	2		
MM 6-8: Arcadia, Manistee, Ludington, Grand Haven, Holland, New Buffalo	Open All Year (lake trout and splake)	The minimum size limit for lake trout and splake shall be 15".	3		

Note: in MH-1, no more than 2 total lake trout and splake combined in daily possession limit.

Regulations for Frogs, Toads, Salamanders, Turtles, Lizards & Snakes

Amphibians and reptiles MAY NOT be shot with firearms (including spring, air, or gas propelled), bow and arrow, or crossbow.

The following shall not be taken or possessed except as authorized by the Director of the Department of Natural Resources: Blanding's, spotted, wood, and eastern box turtles; black rat snake, Butler's garter snake, eastern fox snake, copper-bellied water snake, Kirtland's snake, gueen snake, smooth green snake, and eastern massasauga rattlesnake; boreal chorus frog, Blanchard's cricket frog, pickerel frog, and Fowler's toad; mudpuppy; small-mouthed salamander, marbled salamander, six-lined racerunner, western lesser siren, northern twolined salamander, northern dusky salamander, and mink frog; all reptile eggs; and amphibians and reptiles protected under Part 365 (Endangered Species) of 1994 P.A. 451. For further information check online at Michigan.gov/Fishing or contact any Customer Service Center, see p. 73.

Personal Use: A fishing license is required to take amphibians and reptiles for personal use. Reptiles and amphibians may not be bought, sold or offered for sale. Hand, trap, nets, seines (up to 12 x 4 feet overall dimensions), and hook-and-line may be used. Set lines may not be used to take turtles.

Frogs may be speared but NOT with the aid of an artificial light.

Traps must have a plate or tag attached bearing the name and address of the user in legible English. For taking turtles, no more than 3 traps may be used, mesh traps must be no less than 1" mesh, and traps must be set to allow turtles to surface and breathe.

It is illegal to possess or transport in the field, dressed or processed reptiles or amphibians that cannot be measured or identified.

Snapping turtle carapace length: to obtain the carapace (top of shell) length, use a flexible tape to measure from the nuchal scute (the scute directly behind the turtle's head) to the base of the notch where the two most posterior scutes meet (see image below).

Species	Season	Minimum Size (inches)	Daily Possession Limit	Total Possession Limit
Frogs, toads, salamanders	Last Sat. in May - Nov. 15	none	10 in any combination	10 in any combination
Snapping turtles (NOTE 1)	July 15 - Sep. 15	13" minimum carapace length	2 in combination (no more than 1 of either species)	4 total in combination (no more than 2 of either species)
Softshell turtles	July 15 - Sep. 15	none		
All other turtles (painted, musk, map, red-eared slider); snakes and lizards	Open All Year	none	3 in combination (However, no more than 2 turtles and no more than 1 of any one turtle species)	6 total in combination (However, no more than 4 turtles and no more than 2 of any one turtle species)

NOTE 1: Carapace length: use a flexible tape to measure from the shell behind the turtle's head to the posterior end of the shell.



Image courtesy of PA Fish & Boat Commission.

The following restrictions apply for the species, seasons and waters listed below:

- Nets and seines may not be fished within 100' of any dam.
- Hand nets may be of any circumference and handle length, except for taking minnows (see p. 10).
- Dip nets may not exceed 9' x 9' square and permit is required if equipment is to be left overnight. Permits are available from local DNR Customer Service Center (see p. 73).
- There is a two-gallon daily possession limit on smelt.
- Seines may not exceed 12' x 4' and may only be used for minnows except under a scientific collector's permit issued by the DNR.
- Hoop nets shall be no larger than 36" in diameter and no longer than 7' in length.
- NOTE: Check *Definitions and Terms* (pp. 8-9) for more information.

		Table 5: General Ne	etting Regulations
Season	Gear	*Species	**Waters
March 1 - May 31	Hand Net	Bowfin, Carp, Goldfish, Gizzard Shad, Longnose Gar, Smelt, Suckers	All Great Lakes, L. St. Clair, St. Clair R., Detroit R., and St. Marys R. including all tributaries to those waters from the mouth to ½ mile upstream (except that Thompson Cr. ([Schoolcraft Co.], is closed). See List A for additional inland streams open to hand netting.
March 20 – May 31	Dip Net	Bowfin, Carp, Goldfish, Gizzard Shad, Longnose Gar, Smelt, Suckers	All Lower Peninsula and Upper Peninsula streams, except Designated Trout Streams. See List B for additional streams closed to dip netting.
Dec. 15 – end of Feb.	Hoop Net	Burbot (permit required from local DNR office)	Peshekee R. (Marquette Co .); Au Train R. (Alger Co .) from Au Train L. to mouth; Sturgeon R. (Baraga Co .) from M-38 bridge to mouth; Sturgeon R. (Houghton Co.).
Open all year	Seine, Hand Net, Dip Net	Minnows	All waters, except Designated Trout Lakes & Streams and those waters closed to minnow harvest (see p. 10).
Open all year	Cast Net	Alewife, Minnows, Smelt, Gizzard Shad	Great Lakes, L. St. Clair, St. Clair R., Detroit R., and St. Marys R.

Table 5. General Netting Regulations

*The term "suckers" refers to: suckers (longnose, white, northern hog, spotted), redhorse (silver, golden, black, greater, shorthead), buffalo (bigmouth, black), lake chubsucker, and quillback carpsucker. The term "minnows" refers to small baitfish used as bait: chubs, shinners, dace, stonerollers, sculpins (muddlers), mudminnows, and suckers. Review the netting exceptions list below and p. 24 for regulations that differ from those listed in the table above.

**Review the netting exceptions list below and p.24 for regulations that differ from those listed in the table above.

Netting Exceptions

LIST A – Additional Inland Waters Open to Hand Netting

The following inland waters are open to use of hand nets from March 1– May 31 for bowfin, carp, goldfish, gizzard shad, longnose gar, smelt and suckers:

Alger: Towes Cr.; W. Br. Whitefish R. from Sea Lamprey Barrier (T44N, R21W, S29) downstream 500' to posted signs; Charlevoix: L. Charlevoix and tributaries to 1/2 mile upstream; Chippewa: Trout Cr. down from Big Trout L. (T42N, R3E, S31); Prentiss Cr. (T42N, R2E); Delta: Days R. from sea lamprey barrier downstream for 500'; Rapid R. from Rapid River Falls (T42N, R21W, S19) down to Co. Rd S15; Escanaba R. from mouth to 1st dam upstream of US-2; Ford R. down from Jaeger Rd.; Houghton: Portage L. and tributaries to 1/2 mile upstream; N. and S. Portage Canal and tributaries to 1/2 mile upstream; Torch L. and tributaries to 1/2 mile upstream; Luce: Little Two Hearted R. from mouth upstream to bridge on Co. Rd. 412 (T50N, R9W, S25); Mackinac: Doe Cr. (T43N, R10W, S9); Foley Cr. down from I-75; Hoban Cr. down from US-2; Hudson Cr. (T41N, R11W, S8); Martineau Cr. down from I-75; McClouds Cr.; Milakokia R., Milakokia L. down to Heinz L.; Norton Cr. from M-135 down to S. Manistique L.; Norton Cr. from M-134 to mouth; Pearson's Cr. (T42N, R1W and R1E); Rabbits Back Cr. down from Mackinac Trail; Scrams Cr. (T42N, R11W, S11); Taylor Cr. (T43N, R12W, S2, 11, 12, 13); **Manistee:** Little Bear Cr. down from Bear L. to trunkline US-31; **Menominee:** Big Cedar R. down from mouth of Elwood Cr. (T35N, R25W, S11).

LIST B - Inland Streams Closed to Dip Netting

It shall be unlawful to take or attempt to take any species of fish with dip nets on the following streams:

Arenac: Au Gres R. from Saginaw Bay upstream to M-65 (T22N, R5E, S26); Rifle R. from Steve's Rd. (T19N, R5E, S9) upstream; **Benzie:** Cold Cr. from Crystal L. (T26N, R15W, S26) upstream; **Grand Traverse:** Unnamed Cr. from Green L. (T26N, R12W, S20) upstream to Bridges L.; **Iosco:** Au Gres R. from Saginaw Bay upstream to M-65 (T22N, R5E, S26); **Leelanau:** Houdek Cr. from North Lake Leelanau (T31N, R12W, S35) upstream; **Monroe:** Huron R. from L. Erie upstream to Belleville Dam; Stony Cr. from L. Erie upstream to Finzel Rd. (T5S, R8E, S23); **Wayne:** Huron R. from L. Erie upstream to Belleville Dam. Michigan and Wisconsin share several boundary waters and while the states strive to have consistent regulations across the border there are some discrepancies. Anglers are strongly encouraged to familiarize themselves on fishing regulations for both states. Anglers with a valid Michigan or Wisconsin fishing license can fish either state's boundary waters, however, anglers are required to adhere to the state-specific regulations based on their location while fishing these shared boundary waters. For example, anglers fishing in Michingan waters must follow Michigan's fishing regulations and anglers fishing within Wisconsin's portion of the boundary waters must follow Wisconsin's fishing regulations.

The interstate boundary waters in which fishing is to be governed by the special regulations are: The L. Michigan waters between the breakwalls at the mouth of the Menominee R. beginning at an imaginary line drawn between the most lakeward point of each breakwall. Menominee R., its sloughs and impoundments (Menominee, Dickinson, Iron Cos., Michigan; Florence, Marinette Cos., Wisconsin); Brule R. (Iron Co., Michigan; Florence and Forest Cos., Wisconsin); Brule Island Impoundment, upstream to a line running east-west through the first island upstream from the junction of the Brule and Paint Rivers (Iron Co., Michigan; Florence Co., Wisconsin); Smoky L. (Iron Co., Michigan; Vilas Co., Wisconsin); Norwood L., Lac Vieux Desert, Crystal L., Mill L., Big Bateau L., Mamie L. (Cisco Chain), West Bay L. (Cisco Chain), Big L. (Cisco Chain), Crampton L., Plum L., Tenderfoot L., Roach L., Little Presque Isle L., Cyrus L., Basin L., Stateline L. (Gogebic Co., Michigan; Iron Co., Wisconsin); Montreal R. (Gogebic Co., Michigan; Iron Co., Wisconsin); Montreal R. (Gogebic Co., Michigan; Iron Co., Wisconsin); Det the mouth of Layman Cr. (Gogebic Co., Michigan; Iron Co., Wisconsin); Montreal R. (Gogebic Co., Michigan; Iron Co., Wiscon

NOTE: Cowboy Lake (Dickinson Co.), west of Iron Mountain, is NOT part of the MI-WI Boundary Waters.

Legal fishing methods

- All residents of Michigan and Wisconsin holding a resident sport fishing license from their respective state, or residents of states other than Michigan and Wisconsin holding a sport fishing license issued by either Michigan or Wisconsin may fish in the boundary waters.
- Up to 3 lines per person with a total of 3 hooks or baits may be used.
- · Lines must be attended at all times.
- Crayfish may not be possessed or used for bait on Michigan-Wisconsin boundary waters.
- Dip nets not exceeding 9 feet square or in diameter, without walls may be used in the Menominee R. from April 1- May 14 for taking of suckers, redhorse, carp, smelt, and burbot (except from Hattie Street Bridge in Marinette-Menominee to Menominee Dam upstream and within 200 feet of all other dams).
- Fish shanties used in ice fishing must be legibly marked with the name and address of owner, and persons placing a shanty on these waters shall remove the shanty by midnight of March 15. In Wisconsin boundary waters, fish shanty doors cannot be locked from inside during occupancy.

Weekly Fishing Report

Each week discover the latest fishing hot spots and tips used to catch specific species throughout Michigan—all courtesy of the DNR's Weekly Fishing Report! Here's how you can access the report online at *Michigan.gov/FishingReport* or to your email inbox by signing up at *Michigan.gov/DNR*.



Table 6: Michigan-Wisconsin Boundary Water Regulations (Hook & Line Only -- Use of spear, bow & arrow and crossbow prohibited)

Species	Waters	Seasons	Minimum Size (inches)	Daily Possession Limit
	Smoky L., Montreal R., and Menominee R. mouths to 1st dam.	Open All Year	10"	
Trout, Salmon see (NOTE 1)	Menominee R. and Montreal R. above 1st dam. Brule R. mouth to US-2	Last Sat. in April - Sep. 30	7"	5
	Brule R. above US-2 bridge		Brook Trout 8" Brown Trout 12"	
Smallmouth &	All boundary waters	Open All Year	Catch-and-Immediate-Release	
Largemouth Bass	All boundary waters	3rd Sat. in June - Dec. 31	14"	5 in any combination
	All boundary waters except rivers and impoundments	1st Sat. in May - March 1		5 in any combination
Walleye, Sauger	All rivers and	March 2 - Fri. before 1st Sat. in May	15"	1
	impoundments	1st Sat. in May - March 1		5 in any combination (See NOTE 2)
Northern Pike	All boundary waters	1st Sat. in May - March 1	none	5
Bluegill, Crappie, Sunfish, Yellow Perch	All boundary waters	Open All Year	none	25 in any combination
Muskellunge (including Tiger	All boundary waters	Open All Year		nediate-Release
Muskellunge)	An boundary waters	1st Sat. in June - Dec. 31	50" (Mandatory Registration)	(See NOTE 3)
Lake Sturgeon	All boundary waters	1st Sat. in Sep Sep. 30	60" (Mandatory Registration)	(See NOTES 3 & 4)
Channel Catfish	All boundary waters	Open All Year	none	10
Cisco, Lake Whitefish, Round Whitefish	All boundary waters	Open All Year	none	10 in any combination
All others	All boundary waters	Open All Year	none	none

NOTE 1: Fishing for trout is not allowed during the closed season in the Brule R. upstream from U.S. Hwy 2 Bridge (T41N, B32W, S9) Iron Co., MI and the Montreal R. above Superior Falls flowage. NOTE 2: On Lac Vieux Desert, the daily limit for walleye is 3 with a minimum size limit of 18". NOTE 3: Muskellunge and lake sturgeon harvest are both limited to 1 per angler per year (April 1 - March 31). Anglers who harvest a muskellunge or a lake sturgeon must report by calling 888-636-7778 or by going online at Michigan.gov/RegisterFish. For more information see p. 9. NOTE 4: For the Menominee River, from Grand Rapids Dam downstream to the end of the breakwalls in Green Bay, the daily possession limit for lake sturgeon is 0, catch-and-immediate-release sturgeon fishing only. Residents of Indiana or Michigan may fish the whole lake, but must abide by the regulations in the waters they are fishing. Nonresident license holders (for either state) may only fish in the waters under which the jurisdiction applies for that nonresident license. Nonresidents would need Indiana and Michigan nonresident licenses to fish both sides.

South Clear Lake - Indiana, St. Joseph Co./Michigan, Berrien Co., Indiana Lake - Indiana, Elkhart Co./ Michigan, Cass Co., Fish Lake - Indiana, La Grange Co./Michigan, St. Joseph Co., Lake George - Indiana, Steuben Co./Michigan, Branch Co., Long Lake -Indiana, Steuben Co./Michigan, Hillsdale Co.

SYLVANIA WILDERNESS AREA REGULATIONS

The following lakes in **Gogebic Co.** are subject to special regulations: Banks, East Bear, West Bear, Clark, Corey, Cub, Deer Island, Dorothy, Elsie, Fisher, Florence, Germain, Glimmerglass, Golden Silence, Hay, Helen, High, Honey, Jay, Johnston Springs, Katherine, Kerr, Liluis, Lois, Loon, Louise, Marsh, Moss, Mountain, Snap Jack, Trapper and Whitefish. NOTE: Crooked Lake is covered under general statewide fishing regulations (see p. 12).

Seasons: Statewide seasons apply for all fish species, except that no fishing shall be allowed before the last Sat. in April or after Oct. 31 of each year.

Size Limits

- Lake trout: minimum 30"
- Walleye: minimum 20"
- Northern pike: minimum 30"
- · All other species: no size limit

Possession Limits

- Largemouth and smallmouth bass must be returned immediately to the water without injury and may not be possessed on the special regulation lakes of the Sylvania Wilderness Area.
- Northern pike, walleye and lake trout: not more than 1 fish of any of these species.
- All other species: 10 singly or in any combination of species.

Method of Take

- Hook-and-line fishing only, not to exceed 3 lines to which may be attached a total of 6 hooks on all lines. All hooks attached to a manufactured artificial lure shall be counted as 1 hook.
- Only artificial lures with barbless hooks may be used. "Artificial lure" means any lure that is man-made, in imitation of or as a substitute for natural bait, used to attract fish for the purpose of taking them, and shall include artificial flies. Barbless hooks are defined as a hook from which all barbs have been deleted when manufactured, filed off, or pinched down.
- Live bait, dead or preserved bait or organic or processed food may not be used or possessed at any time on special regulation Sylvania Wilderness Area lakes.



Regular Price Of Any One Item In Stock With Coupon

*Excludes Firearms, Ammunition, Nike & Under Armour. Additional exclusions may apply, see www.dunhamssports.com/couponexclusions.html for details. Not valid for online purchases or Gift Cards. Cannot be used with another offer, coupon, current sale, or clearance item. Only one coupon per customer. Not valid on previous purchases. Void if copied. Not for resale. Dunham's Sports reserves the right to terminate this coupon/offer/discount at any time, without prior notice.



I

A fish disease called Viral Hemorrhagic Septicemia (VHS) has been found in our state. You can help slow the spread of this and other fish diseases by following the regulations on this page. The regulations in effect focus on the use of fish species which are known to be susceptible to VHS. Visit Michigan.gov/VHS for more information.

Baitfish Exclusion Zones

The following locations are vital to hatchery operations and require greater protection. Therefore, baitfish shall not be used or possessed on the following waters:

Benzie Co.: Brundage Cr. and tribs., Kinney Cr. and Stanley Cr., from its confluence with the Platte R. (T26N, R13W, S7), to their headwaters, including Brundage Spring Pond.

Chippewa Co.: Pendills L. (T47N, R4W, S25, 26) including tributary Pendills Cr. downstream to its confluence with L. Superior (T47N, R4W, S28). Sullivan Cr. from its headwaters (T46N, R4W, S32) downstream to its confluence with the N. Br. of the Pine R. (T45N, R4W, S23). Viddian Cr. from its headwaters (T47N, R4W, S32) downstream to its confluence with Pendills Cr. (T47N, R4W, S28).

Marquette Co.: Cherry Cr. from the location of the Cherry Creek Rd. (T47N, R24W, S18) to the headwaters at County Rd 480 (T47N, R25W, S22).

Wexford Co.: Slagle Cr. from M-37 upstream.

General Statewide Provisions

- A person shall not stock baitfish, live fish or roe in public waters of the state prior to receiving a Fish Stocking Permit from the DNR and the permit must be in possession when transporting and stocking the fish.
- It is unlawful to import any uncertified live, dead, preserved, frozen and cut baitfish species found on the list of VHS Fish Species (top right) that are not labeled with their scientific and common name, location of capture, and testing status including the testing certification number. View Fishing Order 245 at Michigan.gov/Fishing.
- 3. Fish caught in a waterbody should only be released into the waterbody where originally caught and not transferred into another location where the fish could not have freely moved to.
- All baitfish or fish collected for personal use as bait or cut bait shall only be used for fishing purposes in the original waters of collection and must be used on a hook.
- 5. A person who trailers a boat over land shall drain all water from the live well(s) and the bilge of their boat upon leaving any body of water.
- 6. It shall be unlawful to purchase and use baitfish, crayfish, or other live organisms from any location not licensed under Part 487 of 1994 PA 451 including, but not limited to, pet shops and live fish markets.

VHS Fish Species (susceptible to VHS)

Anchovies Atlantic herring Atlantic menhaden Atlantic salmon Black bullhead Black crappie Bluegill Bluntnose minnow Brook trout Brown bullhead Channel catfish Cisco (lake herring) Common shiner Creek chub Emerald shiner Eulachon Flathead minnow Flathead catfish Gizzard shad Golden shiner Green sunfish Hybrid sunfish Lake trout

Lake whitefish Largemouth bass Muskellunge Northern pike N. redbelly dace Pacific herring Pumpkinseed Rainbow smelt Rainbow trout **Redear sunfish** Rock bass Sand shiner Smallmouth bass Spotfin shiner Spottail shiner Walleve Warmouth White bass White crappie White sucker Yellow bullhead Yellow perch

Help Michigan's waters stay world-class, put unused bait in the trash!

VHS Clinical Signs

Photos from Dr. Mohamed Faisal, MSU

Hemorrhagic areas on skin Gizzard shad, Lake St. Clair



Hemorrhagic areas near eye Yellow perch, Lake St. Clair

Typical hemorrhagic areas in swim bladder Yellow perch, Lake St. Clair

Hemorrhagic areas in muscle tissue Yellow perch, Lake St. Clair



2023 Michigan Fishing Guide

Exceptions to General Regulations by County

Many water bodies have special regulations that differ from the general Hook & Line Fishing (Table 1, p. 12), General Netting (Table 5, p. 23), and Bow and Spear Fishing regulations (Table 3, pp. 16-17). The following is a list of waters, organized by county, with special regulations **that are NOT included in the following sections of the Fishing Guide:** General Regulations tables cited above; Special Northern Pike and Muskellunge Regulations (see pp. 13-14); Michigan-Wisconsin Boundary Regulations (see pp. 24-25); and Sylvania Wilderness Area Regulations (see p. 26).

Alger:

Rock R. closed to fishing from dam to lower foot bridge downstream from M-28 April 1 - June 30. **Duck and Echo Lks.** (Grand Island), catch-and release on smallmouth bass. **Pictured Rocks National Lakeshore** (contact park for regulation specifics 906-387–3700).

Allegan:

Swan Cr. from mouth upstream to the dam on 118th Ave. restricted to only one single-pointed, unweighted hook no larger than 1/2" from point to shank.

Antrim:

Intermediate R. closed to all fishing from Bellaire Dam to M-88 Bridge April 1 - May 14. **Torch R.** from the Crystal Beach Rd Bridge downstream to L. Skegemog including **Rapid R.** up to Aarwood Rd Bridge - From May 1 - July 1, it shall be unlawful to use other than one single-pointed unweighted hook measuring 1/2-inch or less from point to shank.

Arenac:

Saganing Cr. (upstream from State Rd.) and Pine R. (upstream from State Rd.) closed to fishing March 16 - Fri. before last Sat. in April.

Baraga:

Lakes of Craig Lake State Park (Clair, Craig, Crooked, Keewaydin, Nelligan, Teddy, and Thomas Lks.) artificial lures only; northern pike, muskellunge, largemouth bass, and smallmouth bass must be released, minimum size on walleye is 15", no size limit on other species; possession limit on walleye is 2; otherwise, all general rules apply. Motorboats of all types prohibited on all except Thomas and Keewaydin Lks.; **Sturgeon R.** from Prickett Dam downstream to mouth of Clear Cr. (T50N, R35W, S12) closed to all fishing April 1 - June 30.

Barry:

Williams L. open season is last Sat. in April - Dec. 15, catch-and-immediate-release only.

Bay:

Kawkawlin R. and all tributaries upstream of Euclid Ave., and Saganing Cr. (upstream from State Rd.) and Pine R. (upstream from State Rd.) closed to fishing March 16 - Fri. before the last Sat. in April. On the Kawkawlin R. downstream from Euclid Ave. and the Saginaw R. from upstream of the West Center Street (Douglas G. Schenk) Bridge and all tributaries, the following regulations apply from March 16 - Fri. before the last Sat. in April: Anglers are limited to using unweighted singlepointed hooks, natural bait, and sinkers or weights or artificial lures with unweighted single-pointed hooks.

Benzie:

Platte R. restricted to only one single-pointed, unweighted hook no larger than 1/2" from point to shank; closed to fishing within 300 ft. of upper (hatchery) weir and lower weir whenever either weir is in place; closed to fishing from US-31 bridge at Veteran's Park downstream to Platte L. Jan. 1 – March 31. Betsie R. Homestead Dam closed to fishing Nov. 16 - July 31 within 100 feet of lamprey barrier and fish passage facility (T25N, R15W, S2). Betsie River Homestead Dam closed to fishing from August 1 – November 15 within 300 feet of the lamprey barrier and fish passage facility (T25N, R15W, S2). On all waters of the Betsie R. special artificial lure regulations apply (see p. 8).

Berrien:

Townsend Cr. (T6S, R17W, S19), and the mouth area of Lake Chapin, to a point 100 yards below the Townsend Cr. mouth into Lake Chapin), it is unlawful to use other than one single-pointed, unweighted hook measuring 1/2" or less from point to shank.

Calhoun:

Harts L. catch-and-release only for all species.

Cass:

Corey, Little Crooked and **Stone Lks.** bass minimum size limit is 10". **Indiana L.** no possession of cisco (lake herring).

Charlevoix:

Medusa Cr. and area of L. Michigan for a radius of 100' of mouth closed to fishing when weir is in place. Boyne R. from mouth upstream to dam (T32N, R5W, S5) restricted to one single-pointed, unweighted hook no larger than 1/2" from point to shank. On L. Michigan, within one-half mile of the following islands of the Beaver Island Archipelago: Beaver, Garden, High and Hog the possession season for largemouth and smallmouth bass is July 1 - Dec. 31 and open to bass catch-and-immediate-release all year.

Cheboygan:

Cheboygan R. from the south end of the outermost breakwall at Mullett L. downstream to Cheboygan Dam, and Black R. from Alverno Dam downstream to its confluence with the Cheboygan R. the possession season for walleye shall be May 15 - March 15. Cheboygan R., Indian R., or Black R. unlawful to fish during April 1 -June 15 with spear, bow and arrow, crossbow, dip net or gaff. Black R. between Kleber Dam and Red Bridge (T35N, R1E, S5) unlawful to fish in any manner during April 1 - June 15. Lower Black R. from Alverno Dam down to Mograin Bridge, no fishing April 1 - May 14. Black L. and tributaries no commercial minnow take; sturgeon fishing prohibited except under special season (see p. 15).

Chippewa:

Potagannissing R. from Potagannissing Dam downstream to Maxton Rd. (T42N, R6E, S15) closed to fishing March 16 - May 14.

Crawford:

Wakeley L. open season last Saturday in April – September 30, catch-and-release fishing with artificial lures only. It shall be unlawful to use or possess live bait, dead bait or organic or processed food at any time on the shore or water. Jones L. open season last Saturday in April – September 30, catch-and-release fishing with artificial lures only. It shall be unlawful to use or possess live bait, dead bait or organic or processed food at any time on the shore or water.

Delta:

Little Bay de Noc north of a line drawn from Peninsula Point Lighthouse to the mouth of the Bark R.; no more than 1 walleye 23" or greater in daily possession limit. **Rapid R. Borrow Pit** (Stockyard Pond, T40N, R21W, S5) closed to fishing all year.

Dickinson:

See also Michigan-Wisconsin Boundary Waters Regulations (see pp. 24-25). **Fumee L.** county ordinance currently prohibits access for the purpose of fishing.

Emmet:

Bear R. from foot bridge north of Lake Street upstream to Lake Street Dam (T34N, R5W, S6) restricted to one single-pointed, unweighted hook no larger than 1/2" from point to shank.

Genesee:

Flint R. downstream from Holloway Dam and all tributaries, the following regulations apply from March 16 - Fri. before the last Sat. in April: Anglers are limited to using unweighted single-pointed hooks, natural bait, and sinkers or weights or artificial lures with unweighted single-pointed hooks.

Gogebic:

L. Gogebic the daily possession limit for yellow perch is 25 with no more than 5 yellow perch 12" or greater. See also Michigan-Wisconsin Boundary Waters Regulations (see pp. 24-25). Sylvania Wilderness Area regulations (see p. 26).

Grand Traverse:

Boardman R. closed to fishing whenever weir is in place from 300' above to 300' below. **Arbutus** and **Spider Lks.** bass minimum size limit is 10".

Ionia:

Woodard L. bass minimum size limit is 10".

losco:

Au Gres R. from 50' upstream of Allen Rd. bridge to 500' downstream closed to all fishing March 16 - Fri. before last Sat. in April. **E. Br. Au Gres R.** between DNR lamprey barrier and Legget Rd. closed to fishing Dec. 1 - Fri. before last Sat. in April. Au Sable R. from Foote Dam downstream to the downstream edge of the apron of the dam closed to fishing all year.

Iron:

See also Michigan-Wisconsin Boundary Waters Regulations (see pp. 24-25). **L. Ottawa** no possession of bass. **Fire** and **Indian Lks.** bass possession limit is 1 fish and minimum size limit is 18".

Kalkaska:

Cub L. (T27N, R5W, S19) bass minimum size limit is 10". Torch R. from the Crystal Beach Rd Bridge downstream to L. Skegemog including Rapid R. up to Aarwood Rd Bridge - From May 1 - July 1 - it shall be unlawful to use other than one singlepointed unweighted hook measuring 1/2-inch or less from point to shank.

Kent:

Pratt L. bass minimum size limit is 10".

Keweenaw:

Isle Royale National Park: Michigan fishing laws apply and state license required on L. Superior waters of park. On L. Superior, within 4.5 miles of Isle Royale, no possession of brook trout. (Contact park for specific regulations 906-482-0984 or www. nps.gov/isro/planyourvisit/fishing.htm.)

Lake:

Little Manistee R. 300' above and below the DNR weir is closed to fishing all year; from 300' above DNR weir to Spencers Bridge closed to fishing Jan. 1 - March 31; also from 300' below DNR weir to mouth closed to fishing Sep. 1 - Nov. 14 and Jan. 1 - March 31. On all waters of the **Pere Marquette R.** and Little Manistee R. an artificial lure is defined as a body bait, plug, spinner or spoon (as described on p. 8). **Big Bass L.** (T20N, R14W, S34) bass minimum size limit is 10".

Leelanau:

North Manitou L. bass minimum size limit is 18", the possession limit is 1; fishing restricted to artificial lures only; live bait, dead or prepared bait or organic or processed food may not be possessed on the water or the shore. Florence L. (S. Manitou Is.) fishing restricted to artificial lures only; live bait, dead or prepared bait or organic or processed food may not be possessed on the water or the shore. Hatlem's Cr., it is unlawful to take or attempt to take minnows for personal use.

Livingston:

Spring Mill Pond (Island Lake Recreation Area) March 15 - March 31 no fishing; April 1 - Fri. before the last Sat. in April, catch-and-immediate-release of trout with artificial lures only; last Sat. in April -March 14 statewide regulations apply.

Luce:

Unlawful to launch or retrieve motorized vessel (greater than 5 horsepower) from state land on the **E. Br. Fox R.** from M-28 to the mouth of Cold Cr.

Macomb:

Clinton R. cut-off channel (T2N, R13E): from spillway weir to the Harper Rd. Bridge: the following regulations apply from March 16 - Fri. before the last Sat. in April: Anglers are limited to using unweighted singlepointed hooks, natural bait, and sinkers or weights or artificial lures with unweighted single-pointed hooks.

Manistee:

Little Manistee R. 300' above and below the DNR weir is closed to fishing all year; from 300' above DNR weir to Spencers Bridge closed to fishing Jan. 1 - March 31; also from 300' below DNR weir to mouth closed to fishing Sep. 1 - Nov. 14 and Jan. 1 - March 31. On all waters of the **Betsie** R., all waters of **Bear Cr.** (Manistee Co.), all waters of the Little Manistee R., and the **Manistee R.** from Tippy Dam downstream to Railroad Bridge below M-55 (T21N, R16W, S6), special artificial lure regulations apply (see p. 8).

Marquette:

Deer L. Basin, Carp R./Carp Cr. downstream from M-28 (T47N, R27W, S4), and all other tributaries to Deer L. Basin fishing restricted to artificial lures, catch-and-release only; live bait, dead or prepared bait or organic or processed food may not be possessed on the water or the shore. Fish L. bass minimum size 18" and possession limit is 1 bass only. Salmon-Trout R., from Lower Falls to mouth closed to fishing Aug. 15 - Fri. before last Sat. in April.

Mason:

On the **Sable R.** from mouth upstream to Hamlin Lake Dam, all waters of the **Little Manistee R.**, all waters of the **N. Br. Pentwater R.**, and on all waters of the **Pere Marquette R.** special artificial lure regulations apply (see p. 8).

Menominee:

Lake Michigan waters of Green Bay: see note 3 p. 13. See also Michigan-Wisconsin Boundary Waters Regulations (see pp. 24-25).

Midland:

Tittabawassee R. between Sanford Dam site and mouth of the Salt R. and between Dow Dam and Gordonville Bridge, closed to fishing from March 16 - Fri. before last Sat. in April. Tittabawassee R. downstream from Sanford Dam site, Chippewa, Pine, Salt and all their tributaries the following regulations apply from March 16 - Fri. before the last Sat. in April: Anglers are limited to using unweighted single-pointed hooks, natural bait, and sinkers or weights or artificial lures with unweighted single-pointed hooks.

Monroe:

Crystal Waters State Game Area for all waters - the fishing season is open all year and no possession allowed, catch-and-immediate-release fishing only.

Montmorency:

East Fish, West Fish, and Middle Fish Lks., Hunt Cr. (above Section Z bulkhead T29N, R2E, S25), and Fuller Cr. (in the Hunt Cr. Trout Research Station Area), no fishing. North and South Blue and Walled Lks., open season is the last Sat. in April - Sep. 30, catch-and-immediate-release only, artificial lures only.

Muskegon:

On all waters of the **White R.** (from mouth upstream to Hesperia Dam) and all waters of the **N. Br. White R.** and **Muskegon R.** (upstream to Croton Dam) special artificial lure regulations apply (see p. 8).

Newaygo:

Baptist L., no possession of walleye, channel catfish, flathead catfish or bullheads; Brush and Sand Lks. no possession of channel catfish, flathead catfish or bullheads. Crystal L., no possession of walleye. On all waters of the Pere Marquette R. and Muskegon R. (upstream to Croton Dam) special artificial lure regulations apply (see p. 8).

Oakland:

Upper Bushman L. catch-and-immediate-release only for all species.

Oceana:

On all waters of the **Pere Marquette R.**, **White R.** (from mouth upstream to Hesperia Dam) and all waters of the **N. Br. White R.** and all waters of the **N. Br. Pentwater R.** and **S. Br. Pentwater R.** (upstream to Hart Dam) special artificial lure regulations apply (see p. 8).

Ontonagon:

L. Gogebic the daily possession limit for yellow perch is 25 with no more than 5 yellow perch 12" or greater. W. Br. Ontonagon R. from its confluence with the Victoria Hydro station tailrace (T50N, R39W, SE 1/4 of the SW 1/4 of S29) upstream to Victoria Dam, including the trailrace canal closed to fishing April 1 - Jun. 10. Lake of the Clouds fishing restricted to artificial lures only. It shall be unlawful to use or possess live bait, dead bait or organic or processed food at any time on the shore or water. No spearing, no possession of smallmouth bass. Ontonagon R. no more than 1 walleye over 23" may be possessed in the daily possession limit.

Otsego:

Otsego L. Pike Marsh closed to fishing March 16 - June 15. **Otsego L.** for lake sturgeon regulations (see p. 15).

Presque Isle:

Clinton Cr. closed to fishing April 1 - May 14. Grand L. Pike Marsh unlawful for any person other than state employee to use or operate a motorized vehicle on the access road leading from US-23 to the Grand L. Pike Marsh during March - May, closed to fishing whenever marsh is operating. Rainy R. from confluence with Black L. upstream to N. Allis Rd. Bridge (T35N, R2E, S15) closed to fishing April 1 - May 14. Shuberts Cr. (Monaghan Cr.) from Long L. upstream to Clinton Cr. Rd. (T33N, R7E, S14), closed to fishing April 1 - May 14. Swan R. from 300' above weir to mouth closed to fishing whenever weir is in place.

Roscommon:

Denton Cr. from the Lake James Dam downstream to Houghton L. closed to fishing March 23 - April 23. **Cut R.** from confluence with Backus Cr. upstream to outlet at Marl L. closed to fishing March 23 - April 23.

St. Joseph:

Big Pleasant and **Corey Lks.** minimum size limit for bass is 10".

Saginaw:

Bad R., Cass R., Flint R., Saginaw R. from upstream of the West Center Street (Douglas G. Schenk) Bridge, Shiawassee and Tittabawassee Rivers and all their tributaries the following regulations apply from March 16 - Fri. before the last Sat. in April: Anglers are limited to using unweighted single-pointed hooks, natural bait, and sinkers or weights or artificial lures with unweighted singlepointed hooks.

Schoolcraft:

Thompson Cr. closed to use of hand nets. Senev National Wildlife Refuge waters have limited fishing, contact Refuge office (906-586-9851) or visit www.fws.gov/refuge/Seney. On the Big Island Lakes Complex (Big Island, Bluegill, Bvers, Center, Coattail, Cucumber, Farm [Blush], Jarr, Klondike, McInnes, Mid, Neville, Onega, Pear, Townline, Upper and Vance) no wheeled or motorized vehicles (including electric or outboard motors) are allowed; artificial lures only; no spearing, no netting, and use of live bait prohibited; muskellunge (including tiger muskellunge) fishing season is May 15 - Nov. 30, possession season is 1st Sat. in June - Nov. 30, minimum size limit 42", possession limit is 1 fish per angler per season, anglers must register all harvested muskellunge (see p. 9); northern pike open season May 15 - Nov. 30, minimum size limit 24", and possession limit is 2 northern pike; bass fishing is open from Sat. before Memorial Day - Nov. 30, minimum size limit 18", and possession limit is 1; perch, bluegill and pumpkinseed open season is from last Sat. in April – Nov. 30, possession limit is 5 fish in combination; all other fish no open season. Unlawful to launch or retrieve motorized vessel (greater than 5 horsepower) from state land on the E. Branch Fox R. from M-28 to the mouth of Cold Cr.

Van Buren:

Crooked and **Little Crooked Lks.** bass minimum size limit is 10". **S. Br. Black R.** and all tributaries upstream of Breedsville (Mill Str.) restricted to only one single-pointed, unweighted hook no larger than 1/2" from point to shank.

Washtenaw:

Huron R. from Mast Rd. Bridge in Dexter (T1S, R5E, S32) downstream to Delhi Rd. Bridge (T2S, R5E, S2) catch-and-immediate-release only on bass. Horseshoe L. bass possession limit is 1, minimum size is 14"; northern pike possession limit is 1, sunfish (NOTE 6, p. 14) possession limit is 10.

EAT SAFE FISH – Michigan's Eat Safe Fish Guide

There are many health benefits to eating fish. However, to get the most benefits, the Michigan Department of Health and Human Services (MDHHS) recommends eating fish that are low in chemical contaminants. You can use the Eat Safe Fish Guide (ESF Guide) to find fish that have been tested for chemicals and are safe for everyone to eat.

- MDHHS tests only the parts of the fish that you eat for chemicals. That's the information used to make the guidelines in the ESF Guide.
- The guidelines in the ESF Guide are safe for everyone to use including pregnant women, children, and those with illnesses, like cancer or diabetes.
- You can't see or taste the chemicals that can cause health problems. The only way to know if they're in your fish is to use the MDHHS ESF Guide. Get yours today!

Chemicals can be found in fish from anywhere in the world. The Eat Safe Fish Guide can help you find safer options when eating fish from Michigan. To get a free copy of the MDHHS Eat Safe Fish Guide and other helpful information about choosing and eating safe fish, visit **Michigan.gov/EatSafeFish** or call MDHHS at 1-800-648-6942.



Be aware of PFAS

The Michigan Department of Health & Human Services releases Fat Safe Fish Guides annually in the spring and emergency advisories as needed. Fish across the state are tested for PEAS (per- and polyfluoroalkyl substances). Additionally, they are tested for other chemicals such as mercury as all fish have some amount of mercury. As new guidelines are set as a result of elevated levels of PFAS, Michigan is releasing those advisories outside of the annual Eat Safe Fish Guides update. To be sure you have the most up-to-date information about PFAS fish results, visit Michigan.gov/PFASResponse.



Angler Rights On Public Streams

On fenced or posted property or farm property, an angler wading or floating a navigable public stream (for more information call the DNR's Law Enforcement Division at 517-284-6000) may, without written or oral consent, enter upon property within the clearly defined banks of the stream, or without damaging farm products, walk a route as closely proximate to the clearly defined bank as possible when necessary to avoid a natural or artificial hazard or obstruction, including, but not limited to a dam, deep hole or fence or other exercise of ownership by the riparian owner.

However, per the Michigan Penal Code Section 552c, a person is prohibited from intentionally and without authority or permission from entering in or upon premises or structures belonging to another person that is a "key facility" if that key facility is completely enclosed by a physical barrier of any kind. A key facility includes: a chemical manufacturing facility; a refinery; an electric utility facility; a water intake structure or water treatment facility; a natural gas facility; gasoline, propane, liquid natural gas, or other fuel terminal or storage facility; a transportation facility; a pulp or paper manufacturing facility; a pharmaceutical manufacturing facility; a hazardous waste storage, treatment or disposal facility; and a telecommunication facility.

Railroad Rights-Of-Way

Railroad rights-of-way are private property. Trespassing on railroad property, including the trestles and bridges, is a misdemeanor. Written permission must be obtained from the railroad company to be exempt from railway trespass.

Angler Harassment Information

Anglers in Michigan have the right to enjoy their sport free from unreasonable and deliberate interference. Michigan law prohibits individuals from obstructing or interfering with the lawful taking of aquatic species. The DNR supports fishing as a legitimate form of recreation and as a useful tool in the management of aquatic resources. Michigan Conservation Officers are committed to protecting anglers from the intentional disruption of the fishing experience. Individuals whose fishing is being obstructed should promptly report the violation by calling or texting toll free to 800-292-7800 (Report All Poaching hotline).

Personal Flotation Devices (PFD)

When selecting a PFD, be sure to read the label to verify that it is appropriate for the person's size, weight and intended activity. Try your PFD on to make sure it fits properly and check to make sure it is U.S. Coast Guard approved.

Craft under 16 feet long:

For Great Lakes and connecting waterways, the U.S. Coast Guard requires all vessels less than 16 feet to carry one wearable U.S. Coast Guard approved life jacket for each person on board. For inland waters not connected to the Great Lakes, each person on board must have either a wearable or throwable PFD.

Craft 16 feet or longer:

If your boat is 16 feet or longer, you must have at least one U.S. Coast Guard approved wearable PFD for each person on board:

- Offshore Life Jacket (Type I)
- Near-shore Bouyant Vest (Type II)
- Flotation Aid (Type III)

PLUS you must have one throwable PFD (Type IV) on board:

Michigan law requires:

- Everyone operating, riding on or being towed by a personal watercraft must wear a non-inflatable Type I, II or III PFD.
- Persons less than 6 years old must wear a Type I or Type II PFD when riding on the open deck area of a boat.

Learn more at Michigan.gov/DNRDigests.



Public access to fishing is supported by the Natural Resources Trust Fund

Visit Michigan.gov/DNR and click on "Grants" for more information

The Master Angler Patch is awarded to all entries meeting the established minimum length criteria and that adhere to program requirements described below. All fish must be taken by legal Michigan sportfishing methods, during the open season, and in Michigan waters OPEN TO THE PUBLIC. A photo of the fish being measured by a standard ruler or measuring tape MUST be included in the entry application. Only one entry will be accepted per fish species that are the same length and submitted by the same angler. DNR Fisheries Division reserves the right to reject any application if the entry does not meet the established criteria. Only 1 patch per species will be awarded to each angler per year.

- The Master Angler patch is awarded to anglers who meet the species-specific minimum length and other program requirements. Anglers catching a State Record fish also receive a patch.
- Measuring the length of your fish: Measure your fish from the tip of the nose (or lower jaw) to tip of the tail in a straight line. Do NOT measure in a curve or over the body. Measure to the closest 1/8". Use a standard ruler or measuring tape and take a picture while measuring the fish as required for the program.
- Applications are only accepted via the online form found at Michigan.gov/MasterAngler. The deadline for submitting an entry is Jan. 10, 2024. Color photos of the fish, including at least one of the entire fish being measured with a device that clearly shows and verifies the length must be submitted along with the application. Applications and photos may ONLY be submitted via the online form. Need help submitting? Call 517-284-5830.
- State Record Fish are recognized by weight only. To qualify, your fish must exceed the current listed State Record weight and identification must be verified by a DNR fisheries biologist. See the list of Customer Service Centers on p. 73 and plan on calling ahead for fisheries biologist availability.

When releasing a fish...

Please follow these suggestions to reduce the risk of injury to the fish when practicing catchand-release:

- Never use a gaff.
- · Land your catch carefully and quickly. Avoid handling the fish at all and remove the hook gently with pliers.
- Use a landing net made of soft or knotless mesh and always try to net your fish head first.
- Try to keep the fish in the water and gently cradle it while carefully removing the hook.
- Leave your fish in the water until you are ready to take a photo.
- Do not squeeze the fish and keep your fingers out of the fish's gills since a torn gill could cause the fish to bleed to death.
- Touch your fish as little as possible. Always wet your hands before touching your fish.
- Cut the line near the hook if a fish is deeply hooked. A steel hook will rust away leaving the fish unharmed.
- Release your fish, pointing it into a slow current or gently moving it back and forth until its gills are working properly and the fish regains its balance. Once fully recovered, allow the fish to swim from your hands (large fish may take longer to recover).

Length Measurement Directions

Measure fish from tip of nose (or lower jaw) to tip of tail in a straight line (DO NOT measure in a curve around the body from nose to tail). Measure to the closest 1/8". Tail and jaw should be pinched to get proper measurement.




Illustration provided by Joseph R. Tomelleri©

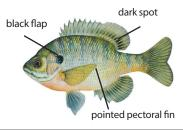
Minimum Entry Lengths & Current State Records

Must meet minimum length and include a picture of fish being measured. Submit entries at Michigan.gov/MasterAngler

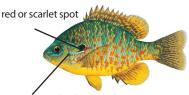
	1	
Species	Minimum Entry Length (inches)	Current State Record (Ibs.)
Bass, Largemouth	21"	11.94
Bass, Rock	12"	3.62
Bass, Smallmouth	21"	9.98
Bass, White	16"	6.44
Bluegill	10"	2.75
Buffalo, Bigmouth	30"	33
Buffalo, Black	30"	54.3
Bullhead, Black	14"	3.44
Bullhead, Brown	14"	3.77
Bullhead, Yellow	14"	3.6
Bowfin	27"	14
Burbot	26"	18.25
Carp, Common	33"	61.5
Carpsucker, Quillback	19"	9.98
Catfish, Channel	30"	40
Catfish, Flathead	35"	53.35
Cisco (Lake Herring)	20"	6.36
Crappie, Black	14"	4.12
Crappie, White	14"	3.39
Freshwater Drum	27"	28.61
Lake Sturgeon	60"	193
Longnose Gar	32"	18
Muskellunge, Great Lakes	46"	58
Muskellunge, Northern	46"	49.75
Muskellunge, Tiger	46"	51.19
Northern Pike	36"	39
Perch, White	11"	2
Perch, Yellow	14"	3.75
Salmon, Atlantic	28"	32.62
Salmon, Chinook	39"	47.86
Salmon, Coho	28"	30.56
Salmon, Pink	21"	8.56
Smelt	10"	12"
Splake	25"	17.5
Sucker, Longnose	17"	6.88
Sucker, Northern Hog	13"	2.54
Sucker, Redhorse	22"	12.89
Sucker, White	21"	7.19
Sunfish, Green	9"	1.53
Sunfish, Hybrid	10"	1.8
Sunfish, Pumpkinseed	9"	2.15
Sunfish, Redear	10"	2.36
Sunfish, Warmouth	9"	1.38
Trout, Brook	14"	9.5
Trout, Brown	24"	41.45
Trout, Lake	34"	61.5
Trout, Rainbow (Steelhead)	32"	26.5
Walleye	29"	17.19
Whitefish, Lake	23"	14.28
Whitefish, Menominee (Whitefish, Round)	15"	4.06

white tip


Bluegill



Pumpkinseed (Sunfish)

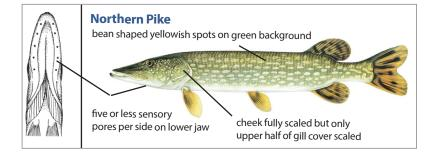



turquoise and yellow bands




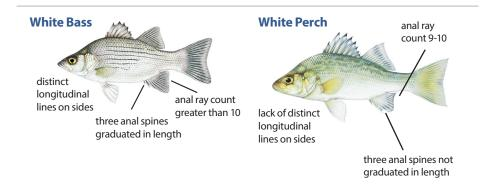
2023 Michigan Fishing Guide


eyes are very reflective





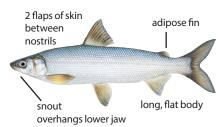







2023 Michigan Fishing Guide

Lake Whitefish



Cisco



Round Whitefish

1 flap of skin between nostrils

> mouth & snout are pointed slightly downward

long, cylindrical body avg. size: 8-12"

adipose fin

Want to learn more about Michigan's fish species?

Visit Michigan.gov/FishID

WalleyeGil's Guide Service



CAPTAIN GIL - 313-288-2031



CAPTGILBE313

0

Thank you, anglers!

Revenue from fishing licenses helps pay for wildlife management and natural resource conservation.

Thanks to anglers like you, Michigan's outdoors will continue to thrive.

AICHIGAN WILDLIFE

COUNCIL

HereForMiOutdoors.org



2023 Michigan Fishing Guide





Inland Trout & Salmon Regulations

The information in this section (pp. 42-65) provides fishing regulations that pertain only to the taking of trout and salmon from inland waters. Check the county listings on pp. 48-65 for specific waters and the regulations placed on each according to the Type listed for that entry. Regulations for lakes and streams are listed in either the lake regulations table (below), stream regulations table (p. 43), or the gear restricted streams section (pp. 44-46). Maps have been developed to assist anglers in identifying inland trout waters and the regulations associated with each Type as indicated by color scheme and text. Maps are only available online at **Michigan.gov/Fishing**. **During closed season dates on inland trout and salmon waters, fishing is prohibited for all species.** Anglers should check the It is Unlawful To section for restrictions on hooks and lures (p. 11) and the Exceptions to General Regulations by County (pp. 28-31) for other restrictions. See p. 8 for the new Artificial Flies definition.



A person shall not at any time take, attempt to take, or possess an Arctic Grayling taken from any of the waters over which the state has jurisdiction.

Inland Trout & Salmon Lake Regulations

The following regulations pertain only to inland lake Types A - F as listed on pp. 48-65. Maps are available online at: *Michigan.gov/FishingGuide*

Lake Type	Fishing and Posession Season	Tackle	Daily Possession Limit	Brook Trout	Brown Trout, Rainbow Trout, & Splake	Lake Trout	Coho, Chinook, & Pink Salmon	Atlantic Salmon
					Minimu	n Size	Limit (inches)
A (61 lakes)	Last Sat. in April - Oct. 31	All except minnows	5/3*	10"	12"	15"	10"	15"
B (55 lakes)	Open All Year	All	5/3*	10"	12"	15"	10"	15"
C (28 lakes)	Open All Year	All	5/3*	8"	8"	8"	10"	15"
D (21 lakes)	Last Sat. in April - Oct. 31	**	1	15"	15"	15"	10"	15"
E (11 lakes)	Open All Year	All	3	15"	15"	15"	10"	15"
F (16 lakes)	Open All Year	All	5/3^	10"	10"	10"	10"	10"

* 5 fish, with no more than 3 trout 15" or greater.

** On Type D lakes, it is unlawful to use or possess live bait, dead or preserved bait or organic or processed food on any of the waters or on shore.

^ 5 fish in any combination, but no more than 3 fish of any one species, except up to 5 salmon (Chinook or coho) may be retained.

Designated Trout Lakes:

All Type A and all Type D lakes are designated trout lakes (see p. 8).

Regulations for Lakes Not Classified as Lake Type:

Except for lakes in the Michigan-Wisconsin Boundary Waters and Sylvania Wilderness Area, any other inland lake not classified by Type is open all year to the taking of trout with an 8-inch minimum size limit and 5 fish daily possession limit, no more than 3 of which may be 15" or greater. Artificial lures and all types of natural bait may be used. See pp. 24-26 for Michigan-Wisconsin Boundary Waters and Sylvania Wilderness Area regulations, respectively.

Inland Trout & Salmon Stream Regulations

The following regulations pertain only to inland stream Types 1-4, and Brook Trout Restoration Areas (BTRA), as listed on pp. 48-65. Maps are available online at: *Michigan.gov/Fishing*.

Types 1-4. NOTE: Chu	nd artificial baits ma			mum Sizo (inches)	e Limit	Daily Possession Limit
Stream Type (Colors below are indicated accordingly on the maps online.)	Fishing Season	Possession Season	Brook Trout	Brown Trout	Atlantic, Chinook, Coho & Pink Salmon, Lake Trout, Rainbow Trout (Steelhead), Splake	All Trout and Salmon
1 (Approx. 1,400 streams)	Last Sat. in April - Sep. 30	Last Sat. in April - Sep. 30	7"	8"		
2 (13 streams)	Last Sat. in April - Sep. 30	Last Sat. in April - Sep. 30	10"	12"		
3 (58 streams)	Open All Year	Open All Year	15"	15"		5 fish,
4 (128 streams)	Open All Year	Last Sat. in April - Sep. 30 for Brook Trout, Brown Trout, and Atlantic Salmon Open all year for all other Trout and Salmon	7"	10"	10"	but no more than 3 trout 15" or greater
Brook Trout Restoration Areas (BTRA)	 waters shall superse season for Brook Tro Lake Trout, and Splal or Splake total comb Big Garlic River a Co.), from County downstream to La S21). Big Huron River Cos.), from Big Eri downstream to La S18). Iron River (Marqu Independence Da downstream to La S18). Little Huron Rive southern border S20) downstream R29W, S17). Pilgrim River and 	and tributaries (Marquei Road 550 (T50N, R26W, ake Superior (T50N, R26W, (Baraga and Marquette c's Bridge (T52N, R30W, ake Superior (T52N, R29 Jette Co.), from Lake um (T51N, R27W, S13) ake Superior (T51N, R26 ar (Marquette Co.), from crossing located at the of section 20 (T52N, R29 to Lake Superior (T52N, at tributaries(Houghton ters downstream to Por	ns which in a day in April - th a daily pos tte 6. 533) W, 7. 535) W, 8. W, 8. W, 9. W, 10 W, 10	ny way confl Sep. 30, the r session limit Portage/Toi Portage Rive South Entry, Ravine Rive (T51N, R31W Silver River (T51N, R31W Silver River (T51N, R32W (T51N, R31W) Silver River (T51N, R32W (T51N, R32W (T51N, R32W) Silver River (T51N, R32W) Silver River (T51N, R32W) Silver Silver (T51N, R32W) Silver (T51N, R32W) Si	ict with the folk ninimum size li of one (1) Brook rch Lake syster r, Portage Cana Houghton Co.). r (Baraga Co.), fr (Baraga Co.), fro (Baraga Co.), fro stream from Ska wnstream to Hu wnstream to Hu out River (Marc Falls (T51N, R2f for. NOTE: Fishi	owing: the harvest mit on Brook Trout, < Trout, Lake Trout n (including the il, North Entry and - rom Sicotte Road m to Huron Bay om Silver River Falls am to Huron Bay m Slate River Falls inee Road T51N, uron Bay (T51N, quette Co.) BW, S13) down to ng season: ust 14; Possession

Regulations for Streams Not Classified as Stream Type or Listed as a Gear Restricted Stream

Except for streams in the Michigan-Wisconsin Boundary Waters, any other inland stream not classified by Type is open to trout fishing all year with an 8" minimum size limit (except 7" for brook trout) and a 5 fish daily possession limit, no more than 3 of which may be 15" or greater, except up to 5 salmon (Chinook or coho) 15" or greater may be retained in the daily possession limit on these waters. Artificial lures and all types of natural bait may be used. Please see pp. 24-25 for Michigan-Wisconsin Boundary Waters regulations.

Designated Trout Streams:

All Type 1, all Type 2, all Gear Restricted Streams (GR), and all Brook Trout Restoration Areas (BTRA) are designated trout streams. Most Type 3 and most Type 4 streams are designated trout streams (check the online maps at *Michigan.gov/Fishing* for more information).

Gear Restricted Streams

Flies Only

🧖 Artificial Lures Only

The following streams have regulations that differ from those in Types 1–4 as listed on p. 43. On all streams managed under gear restrictions, it shall be unlawful to use or possess live bait, dead or preserved bait or organic or processed food on any of the waters or on shore (this restriction does not apply when a stream is under Type regulations). **NOTE:** It shall be unlawful to use or possess scented material on flies-only Gear Restricted Streams. **Gear Restricted Streams are indicated in red color on the maps online at Michigan.gov/Fishing.** See p. 8 for the new Artificial Flies definition.

Au Sable River:

Mainstream (Crawford Co.) from Burton's Landing (T26N, R3W, S11) to South Wakeley Bridge Rd. (Wakeley Bridge): Fishing Season: open all year; Tackle: artifcial flies only; Possession Season: closed all year; except for children under 12 the possession season is open all year; Daily Possession Limit: zero trout; except children under 12 may keep 1 trout; Size Limits: for children under 12 there is an 8-inch minimum size limit and a 12-inch maximum size limit for trout. Mileage: 9.0 miles.

Mainstream (Crawford Co.) from South Wakeley Bridge Rd. (Wakeley Bridge) to McMasters Bridge Rd. (McMasters Bridge): Fishing Season: open all year; Possession Season: last Sat. in April – Sep. 30 for brook trout and brown trout; open all year for rainbow trout; Tackle: artificial lures only; Daily Possession Limit: 2 trout with no more than 1 trout 18" or greater; Size Limits: minimum size limit: brook trout and rainbow trout — 10"; brown trout — 18". Mileage: 8.0 miles.

Mainstream (Oscoda Co.) from Mio power line (T26N, R3E, S7; 44° 39' 40.550" N/ 84° 7' 24.280" W) to Evans Rd. (McKinley Bridge): Fishing Season: open all year; Possession Season: last Sat. in April – Sep. 30 for brook trout and brown trout; open all year for rainbow trout; Tackle: artificial lures only; Daily Possession Limit: 2 trout with no more than 1 trout 18" or greater; Size Limits: minimum size limit: brook trout – 7"; brown trout – 18"; rainbow trout – 10". Mileage: 15.0 miles. North Branch (Crawford Co.) from Sheep Ranch (T28N, R2W, S12; 44° 49' 40.470" N/ 84° 29' 25.933" W) to confluence with Mainstream: Fishing Season: Open all year; Possession Season: last Sat. in April – Sep. 30 for brook trout and brown trout; open all year for rainbow trout; Tackle: artificial files only; Daily Possession Limit: 2 trout with no more than 1 trout 18" or greater; Size Limits: minimum size limit: brook trout and rainbow trout — 10"; brown trout — 18". Mileage: 20.7 miles

South Branch (Crawford Co.) from Chase Bridge Rd. (Chase Bridge) to Lower High Banks (T25N, R2W, S13; 44° 33' 49.735" N/ 84° 29' 59.107" W): Fishing season: open all year; Possession Season: closed all year; except for children under 12 the possession season is open all year; Tackle: artificial flies only; Daily Possession Limit: zero trout; except children under 12 may keep 1 trout; Size Limits: for children under 12 there is an 8-inch minimum size limit and a 12-inch maximum size limit for trout. Mileage: 4.3 miles.

South Branch (Crawford Co.) from Lower High Banks (T25N, R2W, S13; 44° 33' 49.735" N/ 84° 29' 59.107" W) to confluence with Mainstream: Fishing Season: open all year; Possession Season: last Sat. in April – Sep. 30 for brook trout and brown trout; open all year for rainbow trout; Tackle: artificial flies only; Daily Possession Limit: 2 trout with no more than 1 trout 18" or greater; Size Limits: minimum size limit: brook trout and rainbow trout — 10"; brown trout — 18". Size Limits: minimum size limit: brook trout and rainbow trout — 10"; brown trout — 18". Mileage: 11.5 miles.

Black River:

(Otsego and Montmorency Cos.) from Tin Shanty Bridge Rd. to the Town Corner Lake Stairs (T32N, R1E, S31 SE/SE; 45° 6′ 50.872" N/ 84° 21′ 0.488" W): Fishing Season: open all year; Possession Season: last Sat. in April – Sep. 30 for brook trout; open all year for brown trout and rainbow trout; Tackle: artificial lures only; Daily Possession Limit: 5 trout; with no more than 2 brook trout; Size Limits: minimum size limit: brook trout and rainbow trout — 10"; brown trout — 8". Mileage: 4.4 miles.

Cooks Run:

(Iron Co.) from US Forest Hwy 16 to confluence with South Branch Paint River:

 From the last Sat. in April – Sep. 30, this reach of stream shall be managed under Type 2 regulations, except the minimum size limit for brook trout is 7".

From Oct. 1 – the Fri. before the last Sat. in April, this reach of stream shall be managed under gear restricted regulations as follows: Fishing Season: Oct. 1 – the Fri. before the last Sat. in April; Possession Season: closed; except for children under 12 the possession season is open; Tackle: artificial flies only; Daily Possession Limit: zero trout; except children under 12 may keep 1 trout; Size Limits: for children under 12 there is an 8-inch minimum size limit and a 12-inch the maximum size limit for all trout. Mileage: 4.5 miles.

Duck Creek:

(Gogebic Co.) from Railroad Bridge (T44N, R39W, S16) to confluence with Middle Branch Ontonagon River: Fishing Season: open all year; Possession Season: last Sat. in April - Sep. 30 for brook trout and brown trout; open all year for rainbow trout; Tackle: artificial lures only; Daily Possession Limit: 2 trout; Size limits: minimum size limit: all trout – 10". Mileage: 6.5 miles.

Escanaba River:

 (Delta Co.) from Boney Falls Dam to Mouth of Silver Creek: Fishing Season: open all year;
 Possession Season: last Sat. in April – Sep. 30 for brook trout and brown trout; open all year for rainbow trout; Tackle: artificial lures only; Daily Possession Limit: 2 trout; Size Limits: minimum size limit: brook trout — 10"; brown trout and rainbow trout — 12". Mileage: 14.2 miles.

Fox River:

(Schoolcraft Co.) from Fox River State Forest Campground (T46N, R14W, S11; 46° 24' 1.668" N/ 86° 1' 50.271" W) to M-28:

 From the last Sat. in April – Sep. 30, this reach of stream shall be managed under Type 1 regulations. From Oct. 1 – the Fri. before the last Sat. in April, this reach of stream shall be managed under gear restricted regulations as follows: Fishing Season: Oct. 1 – the Fri. before the last Sat. in April; Possession Season: closed; except for children under 12 the possession season is open; Tackle: artificial flies only; Daily Possession Limit: zero trout; except children under 12 may keep 1 trout; Size Limits: for children under 12 there is an 8-inch minimum size limit and a 12-inch maximum size limit for all trout. Mileage: 7.6 miles.

Huron River:

(Oakland Co.) from 50 yards below Proud Lake Dam (T2N, R8E, S18) to 100 yards below Wixom Road (T2N, R7E, S13):

 From the last Sat. in April – Sep. 30, this reach of stream shall be managed under Type 1 regulations.

From April 1 – the Fri. before the last Sat. in April, this reach of stream shall be managed under gear restricted regulations as follows: Fishing season: April 1 – the Fri. before the last Sat. in April; Possession Season: closed; except for children under 12 the possession season is open; Tackle: artificial flies only; Daily Possession Limit: zero trout; except children under 12 may keep 1 trout; Size Limits: for children under 12 there is an 8-inch minimum size limit and a 12-inch maximum size limit for all trout. Mileage: 2.0 miles.

Little Manistee River:

(Lake Co.) from North Peacock Trail (Spencer's Bridge) to Johnson Rd. (Johnson's Bridge): Fishing Season: April 1 – Dec. 31; Possession Season: last Sat. in April – Sep. 30 for brook trout and brown trout; open April 1 – Dec. 31 for all other trout and salmon; Tackle: artificial flies only; Daily Possession Limit: 2 fish, any combination of trout and salmon; Size Limits: minimum size limit: brown trout — 15"; all other trout and salmon — 10". Mileage: 7.5 miles.

Manistee River:

(Crawford Co.) from CO. Rd. 612 to M-72: Fishing Season: open all year; Possession Season: last Sat. in April – Sep. 30 for brook trout and brown trout; open all year for rainbow trout; Tackle: artificial lures only (see p. 8); Daily Possession Limit: 2 trout; with no more than 1 trout 18" or greater; Size Limits: minimum size limit: brook trout and rainbow trout — 10"; brown trout — 18". Mileage: 9.2 miles.

(Crawford and Kalkaska Cos.) from M-72 to Sunset Trail Rd. (CCC Bridge): Fishing Season: open all year; Possession Season: last Sat. in April – Sep. 30 for brook trout and brown trout; open all year for rainbow trout; Tackle: artificial flies only; Daily Possession Limit: 2 trout; with no more than 1 trout 18" or greater; Size Limits: minimum size limit: brook trout and rainbow trout — 10"; brown trout — 18". Mileage: 16.7 miles.

Paint Creek:

 (Oakland Co.) from Gunn Rd. to Tienken Rd.: Fishing Season: last Sat. in April – Sep. 30 for all trout; Possession Season: last Sat. in April – Sep. 30 for all trout; Tackle: artificial lures only; Daily Possession Limit: 2 trout; Size Limits: minimum size limit: all trout — 14". Mileage: 5.0 miles.

Paint River:

South Branch (Iron Co.) from the Mouth of Cooks Run to the Mouth of the North Branch of the Paint River:

From the last Sat. in April – Sep. 30, this reach of stream shall be managed under Type 2 regulations, except the minimum size limit for brook trout is 7".

From Oct. 1 – the Fri. before the last Sat. in April, this reach of stream shall be managed under gear restricted regulations as follows: Fishing Season: Oct. 1 – the Fri. before the last Sat. in April; Possession Season: closed; except for children under 12 the possession season is open; Tackle: artificial flies only; Daily Possession Limit: zero trout; except children under 12 may keep 1 trout; Size Limits: for children under 12 there is an 8-inch minimum size limit and a 12-inch maximum size limit for all trout. Mileage: 10.0 miles.

Pere Marquette River:

(Lake Co.) from M-37 to the Downstream Edge of the Boat Ramp/Slide at Gleason's Landing (T17N, R14W, S13; 43° 52′ 14.521" N/ 85° 55′ 21.752" W): Fishing Season: open all year; Possession Season: closed all year; except for children under 12 the possession season is open all year; Tackle: artificial flies only; Daily Possession Limit: zero trout and salmon; except children under 12 may keep 1 trout or salmon; Size Limits: for children under 12 there is an 8-inch minimum size limit and a 12-inch maximum size limit for all trout and salmon. Mileage: 8.5 miles. (Lake Co.) from the Downstream Edge of the Boat Ramp/Slide at Gleason's Landing (T17N, R14W, S13; 43° 52' 14.521" N/ 85° 55' 21.752" W) to the Upstream Edge of the Boat Ramp at Rainbow Rapids (T18N, R14W, S27; 43° 55' 5.321" N/ 85° 58' 30.719" W):

 From Sep. 1 – the Fri. before the last Sat. in April, this reach of stream shall be managed under Type 4 regulations, with the following exceptions: Fishing Season: Sep. 1– the Fri. before the last Sat. in April; Possession Season: Sep. 1 – the Fri. before the last Sat. in April; Daily Possession Limit: 1 rainbow trout; Size Limits: rainbow trout — 10".

From the last Sat. in April – Aug. 31, this reach of stream shall be managed under gear restricted regulations as follows: Fishing Season: last Sat. in April – Aug. 31; Possession Season: last Sat. in April – Aug. 31; Tackle: artificial lures only (see p. 8); Daily Possession Limit: 2 trout or salmon; with no more than 1 brown trout 18" or greater, and no more than 1 rainbow trout; Size Limits: minimum size limit: all salmon — 10"; brook trout, brown trout, and rainbow trout – 8"; except that the harvest of fish greater than 14" and less than 18" shall be prohibited for brook trout, brown trout, and rainbow trout, brown trout, and rainbow trout.

Pigeon River:

(Cheboygan and Otsego Cos.) from Elk Hill Campground Horse Trail (T32N, R1W, S10; 45° 10' 50.753" N/ 84° 25' 27.866" W) to Pine Grove Campground Stairs (T33N, R1W, S17; 45° 14' 38.497" N/ 84° 26' 47.983" W): Fishing Season: open all year; Possession Season: last Sat. in April – Sep. 30 for brook trout and brown trout; open all year for rainbow trout; Tackle: artificial lures only; Daily Possession Limit: 2 trout; with no more than 1 brown trout; Size Limits: minimum size limit: brook trout and rainbow trout — 10"; brown trout — 12". Mileage: 5.3 miles.

Stay on top of the latest fishing news! Follow us on Twitter @*MDNR_Fisheries*



Stocking Michigan's Public Waters

Find out if any fish have been stocked in your favorite spot at *michigandnr.com/fishstock*

Working to restore a Michigan native!

can get involved!

Arctic Grayling thrived in northern Michigan's coldwater streams until the early 20th century. Now, nearly 50 partners are on a mission to restore self-sustaining populations of this species within its historical range. Discover the work of the Michigan Arctic Grayling Initiative by visiting MiGrayling.org. While there, find out how you

ustration by Joseph R. Tomelleri ©

Celebrating 1873-2023 150 YEARS OF FISH PRODUCTION

The Department of Natural Resources and its predecessors have been rearing fish in Michigan hatcheries since 1873. Over the years, fish-rearing practices and techniques have evolved. Today, the DNR operates six large-scale hatcheries and annually stocks 20-30 million fish of 10 species in the state's inland lakes, streams and Great Lakes.





Trout Trails

Michigan is nationally known as a trout fishing destination with tens of thousands of miles of cold, quality trout streams and hundreds of trout lakes accessible to anglers. But how do you decide where to go? Use the Michigan Trout Trails web application! Discover a detailed list of biologist-verified trout waters that are perfect for your next trip!

Michigan.gov/TroutTrails

County Listing of Lakes and Streams

Below is a listing of the inland lakes and streams that are managed for trout and salmon, along with their respective regulation Type. Please see pp. 42-43 for detailed regulations for each Type. For inland lakes, the lake name will appear under the appropriate county and will be followed by a letter (A-F). The letter designates the Type of regulations that apply to that lake. For streams, the stream name will be followed by a number (2-4, GR for Gear Restricted Streams, or BTRA for Brook Trout Restoration Area, see p. 43) and any upstream/downstream boundaries that apply to that section of stream. Type 1 streams are <u>not</u> **listed in the text except for a few instances as indicated.** For a complete listing of all trout streams, check online or contact any DNR Fisheries Office. An SC indicates a fishing closure for the area and time period mentioned. **Inland Trout/Salmon maps are available online at** *Michigan.gov/Fishing*.

Alcona	
Lakes	Туре
Reid Lake	В
South Hoist Lake	В
Streams	Туре
Au Sable River Mainstream from Evans Rd. (McKinley Bridge) downstream to 4001 Bridge.	2
Au Sable River Mainstream from Alcona Dam to S. Branch River.	4
Black River from confluence with N. Branch Black River downstream to Lake Huron.	4
Pine River from F-41 downstream to Lake Huron.	3
Alger	
Lakes	Туре
Ackerman Lake	В
Addis Lakes	A
Bette's Pond	A
Brian's Pond	A
Cheryl's Pond (T44N, R19W, S25)	В
Cox Pond	A
Grand Marais Lake	A
Hike Lake	A
Irwin Lake	A
Kay's Pond	В
Mirror Lake	В
North (Upper) Shoe Lake	В
Rock River Pond	A
Rock Lake	A
Sawaski Pond (T44N, R19W, S14)	В

Sitka Lake	A
Sullivan Lake	Α
Trueman Lake	A
West John's Lake	A
Streams	Туре
Anna River from Railroad Bridge (T46N, R19W, S14) downstream to L. Superior.	4
Au Train River from Powerhouse below M-94 downstream to L. Superior.	4
Hurricane River from Truck Trail (CO Rd 724, T49N, R15W, S25) downstream to L. Superior.	3
Laughing Whitefish River from Forks (T47N, R22W, S22) downstream to L. Superior.	4
Miner's River from Miner's Falls downstream to L. Superior.	4
Rock River from Railroad Bridge (T47N, R21W, S22) downstream to L. Superior. SC - Closed to Fishing - April 1 – Jun. 30 between dam and its downstream-most foot bridge located downstream from M-28 in T47N, R21W, S15.	4
Sable Creek	4
Sucker River upstream limit is old Grand Marais/ Seney Road Bridge.	4
Allegan	
Lakes	Туре
Kalamazoo Lake/Silver Lake from US-31 down to L. Michigan.	F

Streams	Туре	
Black River Mainstream	3	Lakes
from confluence of North and South branches down to L. Michigan.		Bellaire Pond
Gun River Mainstream	4	Elk Lake
from 122nd Ave. (T2N, R11W, S12)		Green Lake
downstream to US 131 Bridge (T1N, R11W, S18).		Torch Lake
Kalamazoo River	3	Streams
from Calkins Dam (T2N, R14W, S15) downstream to US-31.		Elk River
Middle Branch Black River	4	from Power D
from confluence of Spring Brook	7	downstream t
Creek (T1N, R15W, S22) downstream to confluence of Main Branch Black River.		Elk River Byp from Bypass D
North Branch Black River	3	L. Michigan.
from 111th Ave. (T1N, R16W, S3)	5	Grass River (in
downstream to confluence with Mainstream.		from Lake Bella Torch Lake.
Pine Creek Tributary	4	Intermediate
from 101st Ave. to confluence with Pine	-	from Intermed
Creek (T1N, R12W, S33).		Lake Bellaire. SC - Closed to
Rabbit River Mainstream from US-131 Bridge (T4N, R11W, S31)	4	14 Bellaire Dai
downstream to confluence with		Jordan River
Kalamazoo River (T3N, R15W, S16).		from Graves C downstream t
Silver Creek from M-89 Bridge (T1N, R11W, S26)	2	Manistee Riv
downstream to confluence with		from headwate
Kalamazoo River.		612.
Swan Creek from 109th Ave. (T1N, R14W, S7)	4	Torch River from Torch La
downstream to confluence with		Skegemog.
Kalamazoo River (T2N, R14W, S9). Hook Restriction: On Swan Creek from		Hook Restrict on Torch River
mouth upstream to the dam at 118th		Bridge downs
Ave. it shall be unlawful to use other		including Rap
than one single-pointed unweighted hook measuring 1/2" or less from point		Bridge it shall
to shank.		than one sing hook measuri
Alpena		point to shank
Streams	Туре	
Devils River	4	Streams
from US-23 Bridge downstream to		East Branch A
L. Huron.		Drain)
Long Lake Creek downstream limit is L. Huron.	4	from M-55 dov
Thunder Bay River	3	Rifle River from Sage Lak
from Ninth Street Dam downstream to	3	downstream t
L. Huron.		

Antrim

Туре

ellaire Pond	с
lk Lake	E
ireen Lake	В
orch Lake	E
treams	Туре
lk River rom Power Dam below Elk Lake ownstream to L. Michigan.	3
lk River Bypass rom Bypass Dam downstream to . Michigan.	4
i rass River (inc. Clam River) om Lake Bellaire downstream to orch Lake.	4
ntermediate River om Intermediate Dam downstream to ake Bellaire. C - Closed to Fishing - April 1 - May 4 Bellaire Dam to Highway M-88 Bridge.	4
ordan River om Graves Crossing (T31N, R6W, S32) ownstream to Lake Charlevoix.	4
lanistee River om headwaters downstream to CO. Rd. 12.	2
orch River from Torch Lake downstream to Lake kegemog. Iook Restriction: From May 1 – July 1 n Torch River from the Crystal Beach Rd ridge downstream to Lake Skegemog ncluding Rapid River up to Aarwood Rd ridge it shall be unlawful to use other nan one single-pointed unweighted ook measuring ½-inch or less from oint to shank.	4
Arenac	-
treams	Туре
ast Branch Au Gres River (Whitney irain) om M-55 downstream to Saginaw Bay.	3
ifle River rom Sage Lake Road (T23N, R3E, S22) ownstream to Saginaw Bay.	3

Baraga	
Lakes	Туре
Roland Lake	В
Streams	Туре
Big Huron River from Big Eric's Bridge (T52N, R30W, S35) downstream to L. Superior (T52N, R29W, S18).	4 BTRA
Falls River from US-41 to L. Superior.	3
Otter River from confluence of N. and W. Br. Otter River downstream to Sturgeon River.	3
Ravine River from Sicotte Road (T51N, R31W, S2) downstream to Huron Bay (T51N, R31W, S4).	4 BTRA
Silver River from Silver River Falls (T51N, R32W, S26) downstream to Huron Bay (T51N, R31W, S18).	4 BTRA
Slate River from Slate River Falls (1/2 mile upstream from Skanee Road T51N, R31W, S9) downstream to Huron Bay (T51N, R31W, S8).	4 BTRA
Sturgeon River from US-41 downstream to Prickett Dam.	2
Sturgeon River from Prickett Dam downstream to L. Superior. SC - Closed to Fishing - April 1 - Jun. 30 from the Prickett Dam downstream to mouth of Clear Creek (T50N, R35W, S12).	3
Barry	
Lakes	Туре
Deep Lake	В
Gull Lake	E
Streams	Туре
Augusta Creek from Little Gilkey Lake and Fair Lakes outlets downstream to Knappen Mills Dam.	4
Bassett Creek from Baker Lake downstream to confluence with Thornapple River.	4
Coldwater River from M-43 Bridge (T4N, R8W, S16) downstream to Freeport Road Bridge.	2

Coldwater River from Freeport Rd. downstream to confluence with Thornapple River.	4
Turner Creek from (T3N, R10W, S23) downstream to confluence with Baker Creek (T3N, R10W, S9).	4
Вау	
Streams	Туре
Saginaw River	3
Benzie	
Lakes	Туре
Betsie Lake from M-22 down to L. Michigan.	F
Crystal Lake	E
Streams	Туре
Betsie River from Kurick Rd. downstream to M-22. SC - Closed to Fishing - Betsie River Homestead Dam - Nov. 16 - July 31 within 100 ft. of the lamprey barrier and fish passage facility at T25N, R15W, S2. SC - Closed to Fishing - Betsie River Homestead Dam – Aug. 1 – Nov. 15 within 300 ft of lamprey barrier and fish passage facility. Special Artificial Lure Regulations: apply Aug. 1 - Nov. 15, see p. 8.	4
Otter Creek from Otter Lake outlet (T27N, R15W, S13) downstream to L. Michigan.	4
Platte River from US-31 bridge at Veteran's Park downstream to L. Michigan. NOTE: The daily possession limit shall be 1 rainbow trout from Upper Hatchery Weir to L. Michigan. Hook Restriction: On the Platte River, Benzie Co., it shall be unlawful to use other than one single-pointed unweighted hook measuring 1/2" or less from point to shank. SC - Closed to Fishing – within 300 ft. of the upper (hatchery) weir infrastructure whenever weir is in place. SC - Closed to Fishing – whenever weir is in place within 300 ft of the lower weir. SC - Closed to Fishing – Jan. 1 – March 31 from US-31 bridge at Veteran's Park downstream to Platte Lake.	4

Berrien	
Lakes	Туре
Singer Lake	с
Streams	Туре
Blue Creek	4
Dowagiac River from source downstream to confluence with St. Joseph River.	4
Galien River Mainstream downstream limit is L. Michigan.	4
South Branch Galien River Mainstream only, downstream limit is the confluence with Galien River.	4
St. Joseph River from Indiana state line downstream to L. Michigan.	3
Townsend Cr. (T6S, R17W, S19), and the mouth area of Lake Chapin, to a point 100 yards below the Townsend Cr. mouth into Lake Chapin), Hook Restriction: It is unlawful to use other than one single-pointed, unweighted hook measuring 1/2" or less from point to shank.	1
Branch	
Lakes	Туре
Cary Lake	с
Streams	Туре
Prairie River Mainstream from Bowers Road (T8S, R7W, S4) downstream to McKale Road (T7S, R9W, S8).	4
Calhoun	
South Branch Rice Creek from Concord Rd. downstream to confluence with Kalamazoo River.	4
Nottawa Creek	4
Cass	
Lakes	Туре
Birch Lake	В
Harwood Lake	с
Hemlock Lake	В

Streams	Туре
Curtis Creek Tributaries	2
Dowagiac Creek from Mckenzie Street (T5S, R14W, S31) downstream to M-62.	2
Dowagiac Drain	4
Mill Creek and Tributaries from Preston Road (T7S, R12W, S7) downstream to impoundment at T7S, R12W, S32.	4
Dowagiac River Mainstream (including Dowagiac Drain) from source downstream to confluence with St. Joseph River.	4
Charlevoix	
Lakes	Туре
Lake Charlevoix (including Round Lake)	F
Thumb (Louise) Lake	В
Walloon Lake	В
Streams	Туре
Bear River from Walloon Lake downstream to northern edge of foot bridge north of Lake Street Hook Restriction: On the Bear River, from the northern edge of foot bridge north of Lake Street upstream to Lake Street Dam (T34N, R5W, S6) it shall be unlawful to use other than one single- pointed unweighted hook measuring 1/2" or less from point to shank.	4
Boyne River from P. H. Dam downstream to Lake Charlevoix. Hook Restriction: On the Boyne River, from the mouth upstream to dam (T32N, R5W, S5) it shall be unlawful to use other than one single-pointed unweighted hook measuring 1/2" or less from point to shank.	4
Jordan River from Graves Crossing (T31N, R6W, S32) downstream to Lake Charlevoix.	4
Medusa Creek SC - Closed to Fishing - whenever weir is Tributary to L. Michigan (T34N, R8W, S28) a including an area of L. Michigan in a radius ft from the mouth of Medusa Creek.	ind

Cheboygan	
Lakes	Туре
Hemlock Lake	D
Silver Lake	В
Tower Pond (from dam to M-68)	E
Weber Lake	В
Streams	Туре
Cheboygan River from Cheboygan Dam downstream to L. Huron.	3
Maple River from Woodland Rd. in Emmet Co. downstream to mouth.	4
Mill Creek	4
Pigeon River from Elk Hill Campground Horse Trail to Pine Grove Campground Stairs.	GR p. 46
Pigeon River from Pine Grove Campground Stairs (T33N, R1W, S17) to East Mullet Rd.	4
Sturgeon River from Afton Rd. (Also called Webb Rd. or Wolverine Rd.) downstream to mouth at Burt Lake.	4
Chippewa	
Lakes	Туре
Dukes Lake	В
Highbanks Lake	A
Naomikong Lake	A
Naomikong Pond	A
Streams	Туре
Albany Creek from bridge below lamprey weir to L. Huron.	4
Carp River, Mainstream	4
Halfaday Creek from Lakeshore Drive downstream to L. Superior.	4
Pendill's Creek	4

Lakes	Туре	
Bright Lake	В	
Kneff Lake	Α	
Shupac Lake	Α	
Streams	Туре	
Au Sable River Mainstream from Business Loop 75 (James St.) downstream to Burton's Landing (T26N, R3W, S11).	2	
Au Sable River Mainstream from Burton's Landing downstream to South Wakeley Bridge Rd. (Wakeley Bridge).	GR p. 44	
Au Sable River Mainstream from South Wakeley Bridge Rd. (Wakeley Bridge) to McMasters Bridge Rd. (McMasters Bridge).	GR p. 44	
Au Sable River Mainstream from McMasters Bridge Rd. (McMasters Bridge) downstream to Rainbow Bend power line (T26N, R2E, S3).	4	
Manistee River from headwaters downstream to CO. Rd. 612.	2	
Manistee River from CO. Rd. 612 to M-72.	GR p. 45	
Manistee River from M-72 downstream to Sunset Trail Rd. (CCC Bridge T26N, R6W, S26).	GR p. 45	
North Branch Au Sable River from Sheep Ranch downstream to confluence with Mainstream.	GR p. 44	
South Branch Au Sable River from Chase Bridge Rd. (Chase Bridge) to Lower High Banks.	GR p. 44	
South Branch Au Sable River from Lower High Banks downstream to confluence with Mainstream.	GR p. 44	
Delta		
Lakes	Туре	
Bear Lake	Α	
Carr Lake	Α	
Carr Ponds	Α	
Kilpecker Pond	Α	
Norway Lake	Α	

Crawford

4

downstream to L. Superior.

from H-40 Bridge downstream to L.

Pine River

Huron.

Wintergreen Lake	Α	
Zigmaul Pond	A	
Streams	Туре	
Bark River from 9 Road (Section Line Between T38N, R24W, S20 & 29) downstream to L. Michigan.	4	
Big Fishdam River from County Road 2222 Bridge (T41N, R18W, S9) downstream to L. Michigan.	4	
Days River from Highway M-35 Bridge downstream to L. Michigan.	4	
Escanaba River from Boney Falls Dam downstream to mouth of Silver Creek (T40N, R23W, S11).	GR p. 45	
Ford River from Northland Truck Trail (T43N, R27W, S35) downstream to L. Michigan.	4	
Rapid River from County Road S-15 (T42N, R21W, S19) downstream to L. Michigan.	4	
Sturgeon River from County Road 442 Bridge (T42N, R20W, S13) downstream to L. Michigan.	4	
Tacoosh River from 29th Lane (County Road G-24) downstream to L. Michigan.	4	
Whitefish River from 38th Road (U.S.F.S. 2236) downstream to US-2 bridge in T41N, R21W, S28.	4	
Dickinson		
Streams	Туре	
Ford River from Northland Truck Trail (T43N, R27W, S35) downstream to L. Michigan.	4	
Eaton		
Streams	Туре	
Sebewa Creek and Tributaries	4	
Emmet		
Lakes	Туре	
Walloon Lake	В	

Streams	Туре		
Bear River from Walloon Lake downstream to northern edge of foot bridge north of Lake Street. Hook Restriction:On the Bear River, from the northern edge of foot bridge north of Lake Street upstream to Lake Street Dam (T34N, R5W, S6) it shall be unlawful to use other than one single-pointed unweighted hook measuring 1/2" or less from point to shank.	4		
Carp Lake River from Bridge in (T39N, R4W, S32) downstream to L. Michigan.	3		
Maple River from Woodland Rd., Emmet Co. downstream to mouth.	4		
Gladwin			
Streams	Туре		
North Branch Cedar River from (T20N, R2W, S2) downstream to confluence with Cedar River (T19N, R2W, S20).	4		
Gogebic			
Lakes	Туре		
Beatons Lake	В		
Castle Lake	A		
Cornelia Lake	A		
Imp Lake	В		
Moon Lake	В		
Redboat Lake	С		
Streams	Туре		
Big Carp River from a point 100 yards downstream of Bathtub Falls (T50N, R45W, S1) to L. Superior.	3		
Black River from Rainbow Falls (T49N, R46W, S10) downstream to L. Superior.	3		
Black River from US-2 downstream to Rainbow Falls.	2		
Duck Creek from Railroad Bridge (T44N, R39W, S16) to confluence with Middle Branch Ontonagon River.	GR p. 45		

S	
7	
2	
O	
T	
L ⊲	
Ľ	
Ξ	
Ċ	
ш	
Я	
2	
0	
Ν	
4	
•	
8	
L	
Π	
0	
X	
L	
Δ	
Ζ	
4	

Little Carp River from Traders Fall (T50N, R45W, S2)	3	
downstream to L. Superior.		
Maple Creek from Bridge in (T49N, R46W, S18) downstream to L. Superior.	3	
Middle Branch Ontonagon River downstream limit is Agate Falls.	2	
Omans Creek from County Road 505 downstream to L. Superior.	3	
Presque Isle River from Manabezho Falls to L. Superior.	3	
Grand Traverse		
Lakes	Туре	
Duck Lake	В	
Elk Lake	E	
Green Lake	В	
Sand Lake #1	с	
Streams	Туре	
Boardman River from Beitner Rd. downstream to L. Michigan. SC - Closed to Fishing - Whenever weir is in place within 300 feet upstream or downstream of weir in Traverse City.	4	
Hillsdale		
Lakes	Туре	
Bear Lake	с	
Bird Lake	с	
Houghton		
Portage/Torch Lake system		
(including the Portage River, Portage	BTRA	
Canal, North Entry and South Entry.	Te	
Lakes	Туре	
Clear Lake	D	
Penegor Lake	A	
Perrault Lake	D	
Streams	Туре	
Big Traverse River upstream limit is Gay-Lake Linden Road.	3	
East Branch Ontonagon River	3	
upstream limit is Hwy. M-28.		

Elm River from Road Bridge between (T53N, R36W, S3 &10) downstream to L. Superior.	4	
Graveraet River from mouth of Deer Creek (T54N, R36W, S2) downstream to L. Superior.	4	
Little Elm River from Agate Beach Road (T53N, R36W, S6) downstream to L. Superior.	4	
Otter River from confluence of N. and W. Br. Otter River downstream to Sturgeon River.	3	
Pilgrim River upstream limit is Hwy US-41.	3 BTRA	
Pilgrim River and all tributaries from the headwaters downstream to Portage Lake (T54N, R33W, S5).	1 BTRA	
Salmon Trout River from Redridge Dam downstream to L. Superior.	3	
South Branch Elm River from bridge (T54N, R36W, S29 & S32) downstream to L. Superior.	4	
Sturgeon River from US-41 downstream to Prickett Dam.	2	
Sturgeon River from Prickett Dam downstream to L. Superior. SC - Closed to Fishing - April 1 - June 30 from the Prickett Dam downstream to mouth of Clear Creek (T50N, R35W, S12).	3	
Trap Rock River upstream limit is Cemetery Road (T56N, R32W, S29).	4	
Huron		
Streams	Туре	
Bird Creek	3	
Pigeon River	3	
Pinnebog River	3	
lonia		
Streams	Туре	
Fish Creek from Sidney Rd. (T10N, R6W, S20) downstream to confluence with Maple River.	4	
Prairie Creek	4	

Sebewa Creek and Tributaries	4	
losco		
Streams	Туре	
Au Sable River Mainstream from Foote Dam downstream to L. Huron. SC - Closed to Fishing - Year-round, from Foote Dam to the downstream edge of the apron of the dam.	3	
Au Sable River Mainstream Alcona Dam to S. Br. River.	4	
East Branch Au Gres River (Whitney Drain) from M-55 downstream to Saginaw Bay SC - Closed to Fishing - Dec. 1 - Friday before last Saturday in April between DNR lamprey weir and Legget Road (T21N, R6E, S10).	3	
Pine River from F-41 downstream to Lake Huron.	3	
Tawas River	3	
Van Etten Creek from Van Etten Lake downstream to mouth.	3	
Iron		
Lakes	Туре	
Chicagon Lake	В	
Deadman's Lake	A	
Ellen Lake	В	
Forest Lake	D	
Fortune Pond	A	
Golden Lake	В	
Killdeer Lake	A	
Lake on Three	В	
Madelyn Lake	Α	
Lake Ottawa	В	
Skyline Lake	A	
Spree Lake	Α	
Timber Lake	D	
Streams	Туре	
Cooks Run from US Forest Hwy 16 to confluence with S. Br. Paint River (T44N, R36W, S28).	GR p. 45	

Paint River, South Branch from the Mouth of Cooks Run (T44N,	GR p. 46	
R36W, S28) to the Mouth of the N. Br. of the	p. 40	
Paint River (T44N, R35W, S8).		
Isabella		
Streams	Туре	
Chippewa River from Outlet of Lake Isabella, (T15N, R6W, S35) Isabella Co. downstream to confluence with the Tittabawassee River, (T14N, R2E, S21), Midland Co.	3	
Jackson		
Lakes	Туре	
Farwell Lake	с	
Swains Lake	с	
Streams	Туре	
South Branch Rice Creek from Concord Rd. downstream to confluence with Kalamazoo River.	4	
Kalamazoo		
Lakes	Туре	
Gull Lake	E	
Little Paw Paw Lake	с	
Ruppert Lake	с	
Streams	Туре	
Augusta Creek from Little Gilkey Lake and Fair Lakes outlets downstream to Knappen Mills Dam.	4	
Portage Creek downstream limit is Kilgore Rd. (T3S, R11W, S3).	4	
Silver Creek from M-89 Bridge (T1N, R11W, S26) downstream to confluence with Kalamazoo River.	2	
Kalkaska		
Lakes	Туре	
Bear Lake	В	
Big Blue Lake	В	
Big Guernsey Lake	с	
Big Twin Lake	с	
North Blue Lake	В	

Starvation Lake	с
Streams	Туре
Manistee River from M-72 downstream to Sunset Trail Rd. (CCC Bridge T26N, R6W, S26).	GR p. 45
Manistee River from Sunset Trail Rd. (CCC Bridge T26N, R6W, S26) downstream to M-115.	4
Rapid River from Antrim (Rugg) Pond downstream to Torch River. Hook Restriction: from May 1 – July 1, on Torch River from the Crystal Beach Rd Bridge downstream to Lake Skegemog including Rapid River up to Aarwood Rd Bridge it shall be unlawful to use other than one single-pointed unweighted hook measuring ½-inch or less from point to shank.	4
Torch River from Torch Lake downstream to Lake Skegemog. Hook Restriction: from May 1 – July 1, on Torch River from the Crystal Beach Rd Bridge downstream to Lake Skegemog including Rapid River up to Aarwood Rd Bridge it shall be unlawful to use other than one single-pointed unweighted hook measuring ½-inch or less from point to shank.	4
Kent	
Streams	Туре
Ball Creek downstream limit is confluence with Rogue River.	4
Buck Creek downstream limit is confluence with Grand River.	4
Coldwater River from Freeport Rd. downstream to confluence with Thornapple River.	4
Nash Creek downstream limit is confluence with Rogue River.	4
Rogue River downstream limit is confluence with Grand River.	4

Keweenaw		
Lakes	Туре	
Lost Lake	D	
No Name Pond (T57N, R31W, S8)	Α	
Streams	Туре	
Big Traverse River upstream limit is Gay-Lake Linden Road.	3	
Eagle River upstream limit is dam at Eagle River Village.	4	
Fanny Hooe River upstream limit is Lake Fanny Hooe.	4	
Gratiot River from Bridge (T57N, R32W, S19,20) downstream to L. Superior.	4	
Silver Creek upstream limit is Falls (T58N, R32W, S26).	4	
Silver River upstream limit is Hwy M-26.	4	
Tobacco River upstream limit is mouth of Black Brook Creek.	4	
Lake		
Streams	Туре	
Little Manistee River from North Peacock Trail (Spencer's Bridge T19N, R13W, S5) to Johnson's Road (Johnson's Bridge T20N, R14W, S24). SC - Closed to Fishing - Jan. 1 - Mar. 31 - from a point 300 feet upstream of the DNR weir to Spencer's Bridge.	GR p. 45	
Little Manistee River from Johnson Rd. (Johnson's Bridge) downstream to the boundary with Manistee Lake, which is defined as the power line crossing downstream of Stronach Road Bridge (also referred to as Water Street on some maps). SC - Closed to Fishing - Jan. 1 - Mar. 31 - from a point 300 ft. upstream of the DNR weir to Spencer's Bridge. April 1 - May 15 - from Johnson Rd downstream to 300 feet above the Little Manistee River Weir - only one (1) Rainbow Trout allowed in daily possession limit. Special Artificial Lure Regulations: apply Aug. 1 - Nov. 15, see p. 8.	4	

Pere Marquette River from M-37 to the downstream edge	GR	Lenawee	
of the boat ramp/slide at Gleason's	p. 46	Lakes	Туре
Landing.		Allens Lake	C
Pere Marquette River from the downstream edge of the boat	GR p. 46	Deep Lake	с
ramp/slide at Gleason's Landing to the	p. 40		
upstream edge of the boat ramp at Rainbow Rapids.		Livingston	_
March 15 - May 15 - from upstream		Lakes	Туре
edge of the boat ramp/slide at Gleason's Landing downstream to Reek Rd (Indian Bridge) - only one (1) Rainbow Trout allowed in daily possession limit. Special Artificial Lure Regulations: apply Aug. 1 - Nov. 15, see p. 8. Pere Marquette River	4	Spring Mill Pond, (Island Lake Recreation No fishing March 15 - March 31. Catch-and fishing for trout - artificial lures only - April Fri. before the last Sat. in April; from the las April - March 14, 5 fish limit, 8-inch minimu limit, no more than 3 fish 15" or larger, artifi natural baits may be used.	-release 1 - the st Sat. in im size
from the upstream edge of the boat		Luce	
ramp at Rainbow Rapids (T18N, R14W, S27) downstream to Reek Rd. (Indian		Lakes	Туре
Bridge). March 15 - May 15 - from upstream		Bennett Springs Lake	Α
edge of the boat ramp/slide at Gleason's		Brockies Pond (T46N, R11W, S1)	Α
Landing downstream to Reek Rd (Indian Bridge) - only one (1) Rainbow Trout		Bullhead Lake	Α
allowed in daily possession limit. Special Artificial Lure Regulations:		Camp 8 Lake	с
apply Aug. 1 - Nov. 15, see p. 8.		Dairy Lake	Α
Pine River from Elm Flats Public Access Site to	2	Deer Lake	D
confluence with Tippy Dam backwaters.		Holland Lake	Α
Lapeer		Jack Lake A	
Streams	Туре	Little Whorl Lake	Α
Belle River	4	Moon Lake	D
Leelanau		Pratt Lake A	
Lakes	Туре	Pretty Lake	В
Big Glen Lake	E	Sid Lake	D
Lime Lake	C L	Silver Creek Pond	A
North Lake Leelanau	E	Syphon Lake	A
Streams	Туре	Tank Lake	В
Crystal River	3	Trout Lake	A
from Fisher Dam downstream to L.		Ward Lake	Α
Michigan.	2	Wolverine Lake	A
Leland (Carp) River Shalda Creek	3	Youngs Lake	Α
from Little Traverse Lake outlet (T29N,	4	Streams	Туре
R13W, S10) downstream to L. Michigan.		Blind Sucker River upstream limit is Blind Sucker Flooding Dam.	4

S	
Ζ	
0	
_	
۲Y	
Ľ	
ر_	
E D I	
R	
Ζ	
0	
Μ	
٩	
S	
8	
T	
-	
0	
Ľ	
Τ	
۵	
Ч	
Ζ	

Two-Hearted River from Co. Rd. 407 (High Bridge) downstream to L. Superior.	4
Mackinac	
Lakes	Туре
Millecoquins Pond	Α
Streams	Туре
Black River upstream limit is Peters Truck Trail Footbridge.	4
Brevoort River upstream limit is Brevoort Lake.	4
Carp River Mainstream	4
Crow River upstream limit is outfall of Amadon Pond.	4
Milakokia River Inland-Limstone Co. Railroad Bridge (T41N, R13W, S1) downstream to L. Michigan.	4
Millecoquins River from H-40 bridge downstream to L. Michigan.	4
Pine River from H-40 Bridge downstream to L. Huron.	4
Macomb	
Streams	Туре
Clinton River from Yates Dam above Dequindre Rd. downstream to Lake St. Clair.	4
North Branch Clinton River from 32 Mile Rd. downstream to confluence with Clinton River.	4
Manistee	
Lakes	Туре
Arcadia Lake from M-22 to L. Michigan.	F
Manistee Lake from Railroad Bridge below M-55 (T21N, R16W, S6) to L. Michigan.	F
Portage Lake	F

Streams	Туре
Bear Creek	3
from County Road 600 (T23N, 14W, S6)	
downstream to confluence with Manistee	
River.	
March 15 - May 15 - only one (1) Rainbow	
Trout allowed in daily possession limit.	
Special Artificial Lure Regulations:	
apply Aug. 1 - Nov. 15, see p. 8.	
Betsie River	4
from Kurick Rd. downstream to M-22.	
Special Artificial Lure Regulations:	
apply Aug. 1 - Nov. 15, see p. 8.	
Bowens Creek	4
from St. Pierre Road downstream to	
M-22.	
Little Manistee River	4
	4
from Johnson Rd. (Johnson's Bridge) downstream to the boundary with	
,	
Manistee Lake, which is defined as the	
power line crossing downstream of	
Stronach Road Bridge (also referred	
to as Water Street on some maps).	
SC - Closed to Fishing - Sep. 1 - Nov. 14	
and Jan. 1 - March 31 from a point 300	
feet downstream from the DNR weir in	
T21N, R16W, S25 down to the boundary	
with Manistee Lake, which is defined as	
the power line crossing downstream of	
Stronach Road Bridge (also referred to as	
Water Street on some maps).	
SC - Closed to Fishing - Year-round within	
300 feet of the DNR weir, T21N, R16W, S25.	
SC - Closed to Fishing - Jan. 1 - March 31	
from a point 300 feet upstream of the DNR	
weir to Spencer's Bridge.	
April 1 - May 15 - from Johnson Rd	
downstream to 300 feet above the Little	
Manistee River Weir - only one (1) Rainbow	
Trout allowed in daily possession limit.	
NOTE: The daily possession limit shall be	
1 rainbow trout from 300' downstream	
of Little Manistee River Weir down to the	
boundary with Manistee Lake, which	
is defined as the power line crossing	
downstream of Stronach Road Bridge (also	
referred to as Water Street on some maps).	
Special Artificial Lure Regulations:	
apply Aug. 1 - Nov. 15, see p. 8.	
Manistee River	4
	4
from Hodenpyl Res. downstream to Red	
Bridge.	

Manistee River from Tippy Dam downstream to Railroad Bridge below M-55 (T21N, R16W, S6). March 15 - May 15 - only one (1) Rainbow Trout allowed in daily possession limit. Special Artificial Lure Regulations: apply Aug. 1 - Nov. 15, see p. 8.	3
Pine River from Elm Flats Public Access Site to confluence with Tippy Dam backwaters.	2
Marquette	
Lakes	Туре
Bass Lake	В
Big Trout Lake	E
Brocky Lake	В
Cedar Lake	В
Cranberry Lake	A
Forestville Basin	В
Island Lake (T45N, R30W, S14)	Α
Just Lake	Α
Lake Arfelin	E
Little Brocky Lake	В
Little Shag Lake	В
Moccasin Lake	A
Perch Lake	В
Rockingchair Lake, North	D
Rockingchair Lake, South	D
Section 13 Lake	Α
Silver Lake Basin	В
Slough Lake	A
South Kidney Lake (T45N, R26W, S28)	D
Sporley Lake	E
Strawberry Lake	D
Swanzy Lake	Α
Twin Lake (T45N, R30W, S23)	В
Streams	Туре
Big Garlic River from Forks (T49N, R27W, S12) downstream to L. Superior.	4
Big Garlic River and tributaries from County Road 550 (T50N, R26W, S33) downstream to L. Superior (T50N, R26W, S21).	1 BTRA

Big Huron River from Big Eric's Bridge (T52N, R30W, S35) downstream to L. Superior (T52N, R29W, S18).	4 BTRA
Carp River from Deer Lake Dam (T48N, R27W, S27) downstream to Morgan Creek.	2
Carp River from Morgan Creek downstream to L. Superior. March 15 - May 15 - only one (1) Rainbow Trout allowed in daily possession limit.	3
Chocolay River from confluence of Big Creek (T47N, R24W, S9) downstream to L. Superior.	3
Ford River from T43N, R27W, S33 (Dickinson Co.) downstream to L. Michigan.	4
Harlow Creek from Railroad Bridge (T49N, R26W, S24) downstream to L. Superior.	4
Iron River from Lake Independence Dam (T51N, R27W, S13) downstream to L. Superior (T51N, R26W, S18).	4 BTRA
Little Huron River from unnamed bridge crossing located at the southern border of section 20 (T52N, R29W, S20) downstream to L. Superior (T52N, R29W, S17).	1 BTRA
Salmon-Trout River from Lower Falls (T51N, R28W, S13) down to L. Superior. No fishing - Aug. 15 - the Friday before the last saturday in April.	1 BTRA
Mason	
Lakes	Туре
Pere Marquette Lake from Old 31 Highway to L. Michigan.	F
Streams	Туре
Big Sable River from Bridge Crossing (T19N, R15W, S3) downstream to Hamlin Lake.	4
Big Sable River from Hamlin Lake Dam downstream to L. Michigan. Special Artificial Lure Regulations:	3

Special Artificial Lure Regulations: apply Aug. 1 - Nov. 15, see p. 8.

Big South Branch Pere Marquette River from confluence of Beaver/ Winnepesaug creeks downstream to confluence with Pere Marquette River. March 15 - May 15 - only one (1) Rainbow Trout allowed in daily possession limit. Special Artificial Lure Regulations: apply Aug. 1 - Nov. 15, see p. 8.	4
Lincoln River from confluence of N. and S. Br. of Lincoln River, (T19N, R17W, S32) downstream to L. Michigan.	3
Little Manistee River from Johnson Rd. (Johnson's Bridge) downstream to the boundary with Manistee Lake, which is defined as the power line crossing downstream of Stronach Road Bridge (also referred to as Water Street on some maps). SC - Closed to Fishing - Jan. 1 - March 31 from a point 300 feet upstream of the DNR weir to Spencer's Bridge. April 1 - May 15 - from Johnson Rd downstream to 300 feet above the Little Manistee River Weir - only one (1) Rainbow Trout allowed in daily possession limit. Special Artificial Lure Regulations: apply Aug. 1 - Nov. 15, see p. 8.	4
Pentwater River and all tributaries Special Artificial Lure Regulations: app Aug. 1 - Nov. 15, see p. 8.	ly
Pere Marquette River from the upstream edge of the boat ramp at Rainbow Rapids (T18N, R14W, S27) downstream to Reek Rd. (Indian Bridge). March 15 - May 15 - from upstream edge of the boat ramp/slide at Gleason's Landing downstream to Reek Rd (Indian Bridge) - only one (1) Rainbow Trout allowed in daily possession limit. Special Artificial Lure Regulations: apply Aug. 1 - Nov. 15, see p. 8.	4
Pere Marquette River from Reek Rd. (Indian Bridge) downstream to Old US-31. March 15 - May 15 - only one (1) Rainbow Trout allowed in daily possession limit. Special Artificial Lure Regulations: apply Aug. 1 - Nov. 15, see p. 8.	3

Mecosta		
Streams	Туре	
Little Muskegon River	4	
Muskegon River from US-10 downstream to River Bend Bluffs Public Access Site (T15N, R9W, S31).	4	
Tamarack Creek	4	
Menominee		
Streams	Туре	
Big Cedar River from Veterans Memorial Park Dam (T38N, R26W, S9) downstream to L. Michigan.	4	
Ford River from T43N, R27W, S35 (Dickinson Co.) downstream to L. Michigan.	4	
Walton Creek (River) from Westmann Dam (T35N, R25W, S18) down to L. Michigan.	4	
Midland		
Streams	Туре	
Chippewa River from outlet of Lake Isabella, (T15N, R6W, S35) Isabella Co. downstream to confluence with the Tittabawassee River, (T14N, R2E, S21), Midland Co.	3	
Tittabawassee River from Sanford Dam site downstream to confluence with the Saginaw River. SC - Closed to Fishing - March 16 - Fri. before last Sat. in April between Sanford Dam and the mouth of the Salt River (T15N, R1W, S24). SC - Closed to Fishing - March 16 - Fri. before last Sat. in April between the Dow Dam and Gordonville Bridge (T13N, R2E, S1).	3	
Missaukee		
Streams	Туре	
Manistee River from Sunset Trail Rd. (CCC Bridge T26N, RW, S26) downstream to M-115.	4	
Monroe		
Streams	Туре	

4

2023 Michigan Fishing Guide

Huron River

downstream to L. Erie

from Belleville Lake Dam in Wayne Co.

Montcalm	
Lakes	Туре
Marl Lake	с
Nevins Lake	с
Streams	Туре
Fish Creek from Sidney Rd. (T10N, R6W, S20) downstream to confluence with Maple River.	4
Little Muskegon River	4
Prairie Creek	4
Tamarack Creek	4

Montmorency

Lakes	Туре	
Avalon Lake	В	
Clear Lake	В	
McCormick Lake	В	
Streams	Туре	
Black River from Tin Shanty Bridge Rd. downstream to the Town Corner Lake Stairs (T32N, R1E, S31).	GR p. 45	
Hunt Creek (T29N, R3E) East Fish, West Fish and Middle Fish lakes, and 2.4 miles of Hunt Creek from the Section Z bulkhead south to the Montmorency- Oscoda Co. line, and all of Fuller Creek, all in Sections25-27 and 34-36 is closed to fishing.		
Thunder Bay R. from Atlanta dam to Sucker Cr. confluence upstream of Hillman Pond.	4	
Muskegon		
Lakes	Туре	
Duck Lake from Nestrom Rd. to L. Michigan.	F	
Half Moon Lake	с	
Mona Lake from US-31 to L. Michigan.	F	
Muskegon Lake from M-120 to L. Michigan.	F	

White Lake from Business Route US-31 (in Whitehall) to L. Michigan.	F
Streams	Туре
Cedar Creek from River Rd. (T11N, R15W, S33) downstream to confluence with Muskegon River.	3
Crockery Creek Mainstream from Moore Rd. (T10N, R13W, S4) in Muskegon Co. downstream to confluence with Grand River (Ottawa Co.).	4
Muskegon River from Croton Dam downstream to M-120. March 15 - May 15 - only one (1) Rainbow Trout allowed in daily possession limit. Special Artificial Lure Regulations: apply Aug. 1 - Nov. 15, see p. 8.	3
North Branch Crockery Creek mainstream from Kenowa Ave. (T10N, R13W, S36) downstream to confluence with Crockery Creek mainstream at Ravenna.	4
White River from Hesperia Dam downstream to White Lake (Business Route US-31 in Whitehall) Special Artificial Lure Regulations: apply Aug. 1 - Nov. 15, see p. 8.	4
Newaygo	
Lakes	Туре
Condon Lake	с
Streams	Туре
Big South Branch Pere Marquette River from confluence of Beaver/ Winnepesaug creeks downstream to confluence with Pere Marquette River. Special Artificial Lure Regulations: apply Aug. 1 - Nov. 15, see p. 8.	4
Little Muskegon River	4
Muskegon River from Croton Dam downstream to M-120. March 15 - May 15 - only one (1) Rainbow Trout allowed in daily possession limit. Special Artificial Lure Regulations: apply Aug. 1 - Nov. 15, see p. 8.	3

Rogue River downstream limit is confluence with Grand River.	4
Tamarack Creek	4
Oakland	
Lakes	Туре
Maceday Lake	с
Streams	Туре
Huron River from 50 yards below Proud Lake Dam (T2N, R8E, S18) to 100 yards below Wixom Rd. (T2N, R7E, S13).	GR p. 45
Paint Creek from Gunn Rd. to Tienken Rd.	GR p. 46
Oceana	
Lakes	Туре
Pentwater Lake from Long Bridge Rd (B15) to L. Michigan.	F
Silver Lake downstream limit is L. Michigan.	F
Stony Lake from inlet of Stony Creek to L. Michigan.	F
Streams	Туре
Big South Branch Pere Marquette River from confluence of Beaver/ Winnepesaug creeks downstream to confluence with Pere Marquette River. Special Artificial Lure Regulations: apply Aug. 1 - Nov. 15, see p. 8.	4
North Branch Pentwater River from Oceana Dr. downstream to confluence with mainstream of Pentwater River. Special Artificial Lure Regulations: apply Aug. 1 - Nov. 15, see p. 8.	4
North Branch White River from Arthur Rd. downstream to confluence with White River. Special Artificial Lure Regulations: apply Aug. 1 - Nov. 15, see p. 8.	4
Pentwater River from Hart Dam downstream to confluence with Pentwater Lake (Long	4

White River from Hesperia Dam downstream to White Lake (Business Route US-31 in Whitehall) Special Artificial Lure Regulations: apply Aug. 1 - Nov. 15, see p. 8.	4
Ogemaw	
Lakes	Туре
Lake George	В
Streams	Туре
Rifle River from Sage Lake Road (T23N, R3E, S22) downstream to Saginaw Bay.	3
Ontonagon	
Courtney Lake	В
Mirror Lake	с
Trout Creek Pond	В
Streams	Туре
Big Iron River from Koshak Rd. Bridge (T49N, R43W, S2) downstream to L. Superior.	3
East Branch Ontonagon River upstream limit is Hwy. M-28.	3
East Sleeping River from railroad trestle (T53N, R38W, S25) downstream to L. Superior.	3
Firesteel River (including East & West Branch) upstream limit is Hwy. M-26.	3
Little Iron River upstream limit is Nonesuch Falls (T50N, R43N, S1).	3
Middle Branch Ontonagon River downstream limit is Agate Falls.	2
Middle Branch Ontonagon River Agate Falls is upstream limit.	3
Misery River upstream limit is bridge in T53N, R37W, S15.	3
Ontonagon River	3
Union River from South Boundary Rd. (T51N, R42W, S22) downstream to L. Superior.	4

West Branch Big Iron River from Burnt Dam Bridge (T50N, R44W, S36) downstream to confluence with Big Iron River.	3
West Branch Ontonagon River upstream limit is confluence with Victoria Hydro Station tail race (T50N, R39W, S29). SC - Closed to Fishing - April 1 - June 10 from its confluence with the Victoria Hydro Station tail race in the SE1/4 of the SW1/4 of T50N, R39W, S29 upstream to Victoria Dam.	3
Osceola	
Lakes	Туре
Center Lake	с
Streams	Туре

Muskegon River from US-10 downstream to River Bend Bluffs Public Access Site (T15N, R9W, S31).

Oscoda

4

Oscoda		
Lakes	Туре	
Crater Lake	А	
Loon Lake	В	
Streams	Туре	
Au Sable River Mainstream from McMasters Bridge Rd. (McMasters Bridge) downstream to Rainbow Bend power line (T26N, R2E, S3).	4	
Au Sable River Mainstream from Mio Dam down to the Mio power line at (T26N, R3E, S7).	4	
Au Sable River Mainstream from Mio power line (T26N, R3E, S7) downstream to Evans Rd. (McKinley Bridge).	GR p. 44	
Au Sable River Mainstream from Evans Rd. (McKinley Bridge) downstream to 4001 Bridge.	2	
Otsego		
Lakes	Туре	
Big Chub Lake	В	
Bridge Lake	В	
Ford Lake	D	
Heart Lake	В	
Lost Lake	D	

D
В
D
D
D
Туре
GR p. 45
2
2
GR p. 46



Ottawa		
Lakes	Туре	
Lake Macatawa from River Ave. to L. Michigan.	F	
Pigeon Lake from Lakeshore Drive to L. Michigan.	F	
Streams	Туре	
Crockery Creek Mainstream from Moore Rd. (T10N, R13W, S4) in Muskegon Co. downstream to confluence with Grand River (Ottawa Co.).	4	
North Branch Crockery Creek mainstream from Kenoa Ave. (T10N, R13W, S36) downstream to confluence with Crockery Creek mainstem at Ravenna.	4	
Sand Creek	4	
Presque Isle		
Lakes	Туре	
Bear Den Lake (T33N, R2E, S32)	В	
Streams	Туре	
Ocqueoc River from Barnhart Lake down to L. Huron.	4	
Swan River from US-23 Bridge downstream to L. Huron. SC - Closed to Fishing - Whenever weir is in place - from 300 feet above weir to mouth (T35N, R6E, S20 & S29).	3	
Trout River from dam (T35N, R5E, S17) downstream to L. Huron.	3	

Roscommon		
Lakes	Туре	
Higgins Lake	E	
Saginaw		
Streams	Туре	
Saginaw River	3	
Tittabawassee River from Sanford Dam site downstream to confluence with the Saginaw River.	3	
Schoolcraft		
Lakes	Туре	
Banana Lake	В	
Bear (Nineteen) Lake	В	
Kings Pond	Α	
Lost Lake	Α	
Ned's Lake	D	
Spring Pond	A	
Twilight Lake	D	
Streams	Туре	
Fox River from Fox River State Forest Campground (T46N, R14W, S11) to M-28.	GR p. 45	
Manistique River from Papermill Dam downstream to Lake Michigan. March 15 - May 15 - only one (1) Rainbow Trout allowed in daily possession limit.	4	
Milakokia River Inland-Limstone Co. Railroad Bridge (T41N, R13W, S1) downstream to L. Michigan.	4	
St. Clair		
Streams	Туре	
Belle River	4	
Black River from private dam in Port Huron State Game Area downstream to confluence	3	
with St. Clair R.		

St. Joseph	
Streams	Туре
Curtis Creek and Tributaries	2
Mill Creek and Tributaries from Preston Road (T7S, R12W, S7) downstream to impoundment at T7S, R12W, S32.	4
Prairie River Mainstream from Bowers Road (T8S, R7W, S4) downstream to McKale Road (T7S, R9W, S8).	4
Unnamed Tributary (T6S, R10W, S26).	4
Van Buren	
Lakes	Туре
Shafer Lake	с
Streams	Туре
Black River Mainstream from confluence of N. and S. Br. down to L. Michigan.	3
Brush Creek (Except Reynolds Lake Drain) from 63rd Ave. downstream to confluence with Paw Paw River.	4
Dowagiac River Mainstream (including Dowagiac Drain) from source downstream to Pucker Street (T7S, R17W, S13).	4
Pine Creek downstream limit is 101st Ave. (T1N, R12W,S32).	4
South Branch of the Black River from Hamilton Street Bridge (T2S, R16W, S1) downstream to confluence with mainstream (T1S, R17W, S2). Type 1 from Hamilton St.Bridge up to Bangor City Dam. Hook Restriction: South Branch Black River and all Tributaries upstream of Breedsville (Mill Str.) - it shall be unlawful to use other than one single-pointed unweighted hook measuring 1/2" or less from point to shank.	3
South Branch Paw Paw River (aka Gates Drain or West Branch) and tributaries downstream to the railroad bridge downstream of I-94 (T3S, R14W, S14).	4

Wayne	
Туре	
4	
Туре	
4	
2	

2023 Michigan Fishing Guide



Michigan's Recreation Passport

The Recreation Passport is your key to accessing more than 100 state parks and recreation areas, 1,300-plus state-managed boating access sites, 140-plus state forest campgrounds, thousands of miles of trails and other outdoor spaces – all year long!

Funds derived from the Recreation Passport go right back into maintaining and improving these treasured outdoor spaces, and protecting natural and cultural resources for the next generation.

See resident and nonresident fees, information on local grants and much more at Michigan.gov/RecreationPassport.



Outdoor Skills Academy

Learn the skills, tricks and tips needed to try something new outdoors from the pros with the DNR Outdoor Skills Academy.

Classes around the state offer expert instruction, gear and hands-on learning for a range of activities, from hunting and fishing to backpacking, birding and much more.

Michigan.gov/OutdoorSkills

Other sources of fishing and fisheries information

Great Lakes Fishery Commission: *GLFC.org*

Great Lakes Fishery Trust: *GLFT.org*

Fly Fishers International: flyfishersinternational.org

Michigan Charter Boat Association: *michigancharterboats.com* Michigan Council of Trout Unlimited: *MichiganTU.org*

Michigan Steelhead and Salmon Fishermen's Association: *MichiganSteelheaders.org*

Michigan Sea Grant: *MichiganSeaGrant.org*

Michigan United Conservation Clubs: *MUCC.org* Recreational Boat and Fishing Foundation: **TakeMeFishing.org**

Chippewa Ottawa Resource Authority: 1836CORA.org

Great Lakes Indian Fish & Wildlife Commission: *GLIFWC.org*

Michigan Department of Health & Human Services' Eat Safe Fish Information: *Michigan.gov/EatSafeFish*

Looking for a new location to fish?

Visit Michigan.gov/Fishing to search Trout Trails, Family Friendly Fishing Waters, Roadmaps to Fishing Michigan's Great Lakes and fishing locations by region.

Visit Michigan.gov/DNRDigests to view the digital version of the 2023 Fishing Guide for the most up to date rules and regulations.

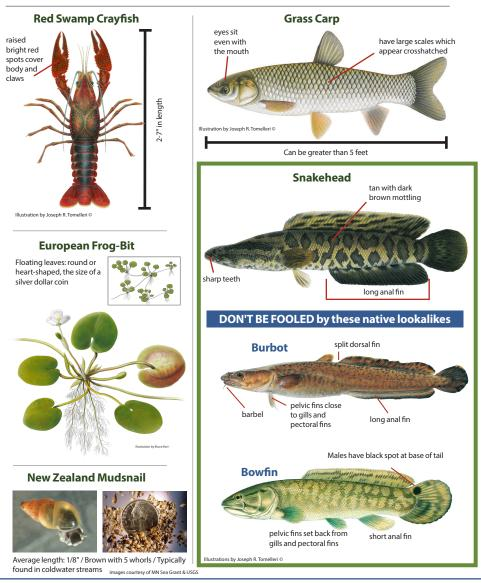
- Download and use the guide on the go
 - Keep fishing regulations with you as you go on the water. Visit Michigan.gov/DNRDigests to view videos explaining how to conveniently access the fishing guide on your smartphone or mobile device, and take them with you wherever you go.

Aquatic Invasive Plants and Animals

Michigan's waters are threatened by aquatic invasive plants and animals which negatively affect recreational fishing and harm the economic and natural resources of the state. Species such as the zebra mussel, round goby, sea lamprey, Eurasian ruffe, European frog-bit, Eurasian watermilfoil, and rusty crayfish are causing significant damage to our waters, and others are knocking at the door. The DNR works alongside the Department of Environment, Great Lakes, and Energy (EGLE) and the Department of Agriculture and Rural Development (MDARD) to prevent, detect, and control invasive species when possible.

You can help reduce the spread of invasive species by properly disposing of bait in the trash, cleaning gear before leaving a waterbody, and reporting any potential invasive species at *Michigan.gov/Invasives*.

The following illustrations show a few of the most serious aquatic invasive species threatening Michigan:

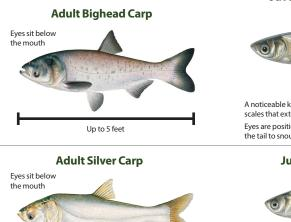


2023 Michigan Fishing Guide

Invasive Carp Identification

Adult bighead and silver carp are large fish that can be easily identified by the position of their eyes. Both species have eyes that are below a line from the fork of the tail to the mouth. Juvenile invasive carp can be easily confused with minnows and you may find one in your bait bucket. Anglers are reminded to dispose of any unused bait in the trash!

If you believe you have seen or caught an invasive carp, DO NOT RELEASE IT. Please TAKE A PHOTO and visit Michigan.gov/Invasives to fill out an online invasive carp reporting form, or call the DNR at 517-284-5830.



Juvenile Bighead Carp



A noticeable keel (ridge on the underbelly) with no scales that extends from the pelvic fin to the anal fin Eyes are positioned below the line extending from the tail to snout



Adult Invasive Carp illustrations by Joseph R. Tomelleri ©

Juvenile Silver Carp



A noticeable keel (ridge on the underbelly) with no scales that extends from the gills to the anal fin

Eyes are positioned below the line extending from tail to snout

Juvenile Invasive Carp illustrations by Emily Damstra ©

Help Stop the Spread!

It's the Law!

DO NOT launch or transport a watercraft or trailer unless it is free of aquatic organisms, including plants.

DO NOT transport a watercraft without removing all drain plugs and draining water from bilges, ballast tanks and live wells.

DO NOT release unused bait into the water.

DO NOT move fish or fish parts from one body of water to another.

Recommended steps to prevent the introduction and spread of invasive species and fish disease:

- **CLEAN** your boat, trailer, waders and equipment.
- DRAIN live wells, bilges and all water by pulling drain plugs.
- DRY boats and equipment for five days before moving to a new waterbody.
- **DISPOSE** of unwanted bait in the trash.
- PURCHASE live bait from a retailer or collect it from the same waterbody where you will be fishing.



The DNR wants to emphasize the importance of reporting anything unusual you see, including unidentified fish. Anglers should make a note of the day, time and location of the discovery and take a picture, if possible. Submit these reports by visiting *Michigan.gov/Invasives*.

2023 Michigan Fishing Guide

Fishing Tournament Information

The following shall be registered online using the DNR's Michigan Fishing Tournament Information System:

- 1. All bass fishing tournaments
- 2. All walleye fishing tournaments

3. All competitive fishing events targeting muskellunge

Tournaments and muskellunge competitive fishing events must register online at: www.mcgi. state.mi.us/fishingtournaments/. Tournament directors shall verify all tournament participants and provide a unique registration receipt to all participating anglers. Tournament directors shall report tournament results to the DNR by December 31, annually.

A fishing tournament is considered one that meets all of the following criteria: (a) the determination of a winner is based on the cumulative weight or length of the targeted fish species caught by an angler or team of anglers; (b) occurs during a defined period, which can be on one or multiple days but does not exceed five days; (c) is anchored to a single boating access site or designated nearby location where fish caught by participating anglers or teams are to be weighed-in, entered or the group is otherwise operating their event from; and (d) is limited to a single waterbody or connected waterbodies [ex: Lake St. Clair, Detroit River and Lake Erie] that are accessed by a common access site.

A fishing tournament is **not** where "winning" or prize distribution is determined solely on one or more of the following criteria: (a) who caught the largest fish or some combination of big fish awards; (b) who caught the smallest fish; (c) who caught the first fish; (d) who caught the most fish species; and/or (e) any other format that does not involve an angler or team of anglers entering a cumulative weight or length of the target species.

A competitive fishing event is considered to be any other organized competition among anglers involving prize distribution or the declaration of a winner that is not defined as a fishing tournament. For more information, consult Fisheries Order 250 at Michigan.gov/FishingTournaments.

The Fishing Tournament Information System can be used by the public to determine where and when fishing tournaments are scheduled.

Boat Registration

For information about boat registration, please see "The Handbook of Michigan Boating Laws & Responsibilities" available online at *Michigan.gov/Boating*. Boat registrations are handled through the Secretary of State.

Lead Alternatives

The DNR would like to remind anglers that lead can cause mortality when ingested by mammals and birds. There are nontoxic alternatives to lead such as tin, bismuth, steel and tungsten-nickel alloy for use in jigs, sinkers and other gear. These materials can be found at established sporting goods retailers and online.

Ice Shanties

A person placing a shanty on the ice for fishing shall permanently affix their name and address **OR** drivers license number **OR** DNR sportcard number on ALL SIDES of the shanty in legible alphanumeric letters that are at least 2" in height. The letters shall be readily visible and consist of material not soluble in water. The information identifying the owner must be on the shanty and may not be placed on a board or other material that is then attached to the shanty. Tents or other temporary shelters must be removed from the ice at the conclusion of each day's fishing activity and do not require identification.

Persons placing a shanty on the waters of the **Upper Peninsula** shall remove the shanty by midnight of March 31 each year. Persons placing a shanty on Michigan-Wisconsin boundary waters shall remove the shanty by midnight of March 15 each year (see pp. 24-25).

Persons placing a shanty on waters in the counties of Alcona, Alpena, Antrim, Arenac, Bay, Benzie, Charlevoix, Cheboygan, Clare, Crawford, Emmet, Gladwin, Grand Traverse, Iosco, Isabella, Kalkaska, Lake, Leelanau, Manistee, Mason, Mecosta, Midland, Missaukee, Montmorency, Newaygo, Oceana, Ogemaw, Osceola, Oscoda, Otsego, Presque Isle, Roscommon or Wexford shall remove the shanty by midnight of March 15 each year. Persons placing a shanty upon the waters of the remaining portion of the Lower Peninsula shall remove the shanty by midnight on March 1 each year. Shanties placed on L. St. Clair shall be removed before sunset on the first Sunday after Feb. 20 each vear. In all areas, a shanty must be removed if ice conditions become unsafe, regardless of the date. After the above dates, a shanty must be removed at the end of each day's fishing activity.

Parasites and Diseases of Fish

Occasionally anglers catch fish with black, pinheadsize spots which cause the fish to have a peppered appearance, or a fish may be caught which has white-to-yellow-colored grubs under the skin or in the flesh. Yellow perch taken from the shallower waters of the Great Lakes often contain red worms coiled within the body cavity. These conditions are caused by common fish parasites. Fish with these parasites are safe to eat because the parasites are killed by cooking. Black spot and yellow grub parasites are most common in bass, sunfish (all species) and northern pike. These parasites may be found in other species of fish as well. Red worm is specific to yellow perch.

It is not unusual for anglers to catch walleye with pink, whitish or yellowish wart-like growths on their bodies and fins. These markings are caused by fish viruses, the most common of which is called lymphocystis. This is primarily a skin disease, and the flesh is usually not affected. Lymphocystis is harmless to humans and affected fish are safe to eat. Skinning the fish usually removes all diseased tissue. If a legal-size fish is heavily affected and appears aesthetically unpleasing, it should be kept for disposal because a fish that is released will only spread more virus. Please note, if you keep a fish for disposal it is still part of your daily possession limit.

Northern pike from some waters occasionally are caught with various size and colors of external tumors which may be whitish, creamy, pink or red. In advanced stages, the tumors are ugly open sores tinged with red and often are referred to as red sore. These tumors are caused by a naturally occurring virus which is specific to northern pike and muskellunge. The disease is not known to be infectious to other animals or humans; however, affected fish are not aesthetically pleasing and should not be eaten. Affected fish (of legal size) should be kept for disposal because a fish that is released may spread the infection to other fish. Please note, if you keep a fish for disposal it is still part of your daily possession limit. Anglers are encouraged to report unusual looking fish or fish with lesions or pathogens using the sick or dead aquatic species form at **Michigan.gov/ EyesinTheField.**

Seasonal Fish Mortalities

Throughout the year, it is not uncommon to witness dead or dying fish in ponds and lakes across the state. Many incidents stem from natural causes such as winter kill, brought about by a depletion of oxygen supplies coincident with heavy snow and ice cover; stress (brought about by low oxygen levels); periods of unusually rapid temperature increase or natural stresses associated with spawning. The deaths may be viewed as nature's way of reducing the fish population and selecting those fish which are most fit for survival. If you suspect a fish kill is caused by non-natural causes, please fill out the sick or dead aquatic species form at **Michigan.gov/EyesinTheField.**

Feb 18 & 19, 2023 June 10 & 11, 2023 Feb 17 & 18, 2024 June 8 & 9, 2024



Two weekends a year, families and friends can enjoy one of Michigan's premier outdoor activities - fishing - for FREE!

A fishing license is not required on these days. Residents and out-of-state visitors may enjoy fishing on both inland and Great Lakes waters for all species of fish. All fishing regulations will still apply. On these weekends the Recreation Passport fee at all Michigan state parks and recreation areas is waived as well!

Visit Michigan.gov/FreeFishing for more information on Free Fishing Weekends!

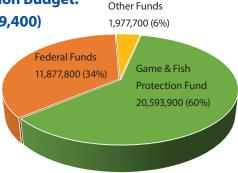
Thank you for purchasing a Michigan Fishing License

Each year an estimated two million Michigan residents and nonresidents fish Michigan waters. Recreational fishing is the largest and highest-valued use of the state's fishery resources. The economic impact of sport fishing is in excess of \$4 billion annually and provides more than 38,000 jobs. The mission of the DNR Fisheries Division is to protect and enhance Michigan's aquatic life and habitats for the benefit of current and future generations. Revenue from fishing and hunting license sales supports DNR activities to enhance Michigan's natural resources. The license sales also increase federal revenue to the State of Michigan for the management of these resources. Please help to support Michigan's abundant natural resources by purchasing a fishing and hunting license each year. Learn more at *Michigan.gov/ItsYourNature*.

Fisheries Division Appropriation Budget: Fiscal Year 2022-2023 (\$34,449,400)

Funding Sources Game and Fish Protection Fund: \$20,593,900 (60%)

The funds are mainly derived from fishing and hunting license revenues and all monies are earmarked for fishing- and hunting-related operations.



Federal Funds: \$11,877,800 (34%)

Our primary federal funding source is the Sport Fish Restoration fund program, which comes from a federal excise tax on fishing equipment and a portion of the federal fuel tax revenue attributed to motorboats. Michigan received \$11.9 million in fiscal year 2022 (eighth highest in the nation) based on a distribution formula of land/water area and number of state fishing license holders. Of this amount, \$10.1 million was used for Fisheries Division programs. The remaining \$1.8 million was used by Parks and Recreation Division for projects in support of boating access.

Other Funds: \$1,977,700 (6%)

State general fund/general purpose, litigation settlement and private funds.

Appropriations by Program (Total: \$34,449,400)

Fisheries Resources Management: \$23,076,600 (67%)

Expenditures are for the protection and maintenance of healthy Great Lakes and inland waters and fish communities.

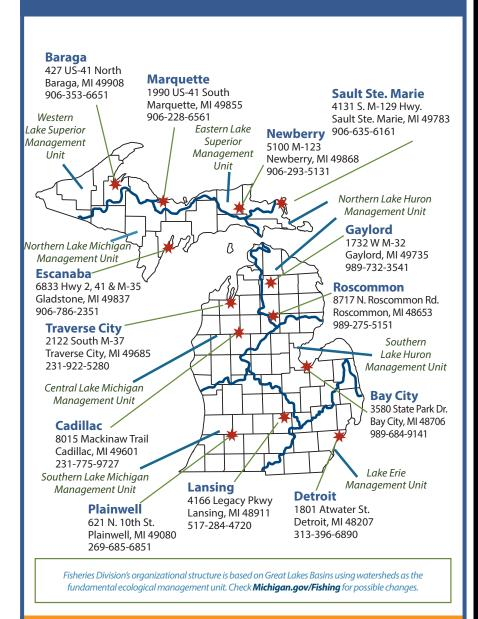
Fish Production Program: \$10,736,800 (31%)

Expenditures are for the hatching, rearing and transportation of fish required for management of both the Great Lakes and inland fisheries.

Aquatic Resource Mitigation Program: \$636,000 (2%)

Expenditures are for the mitigation of damages related to the settlement of permit violations in Michigan waters. Funds are used for fish habitat rehabilitation, for the protection of intact habitat as compensation for damages, and to improve fishing access.

DNR Customer Service Centers



RAP (Report All Poaching -- Call or Text): 800-292-7800

The newest addition to your tackle box



Michigan DNR Hunt Fish, an official app of the Michigan Department of Natural Resources, gives you a mobile path to buy and store licenses, report harvests, access guides and digests, and get the latest hunting and fishing updates.

It's never been easier to get DNR licenses and information – download the free app and get started today! Available on Google Play or the App Store.

